



DIVISION 2 INFORMATION

DIVISION ENGINEER:

Anthony Echelle

9


COUNTIES SERVICED:

1,656.88

TOTAL ROAD MILES:

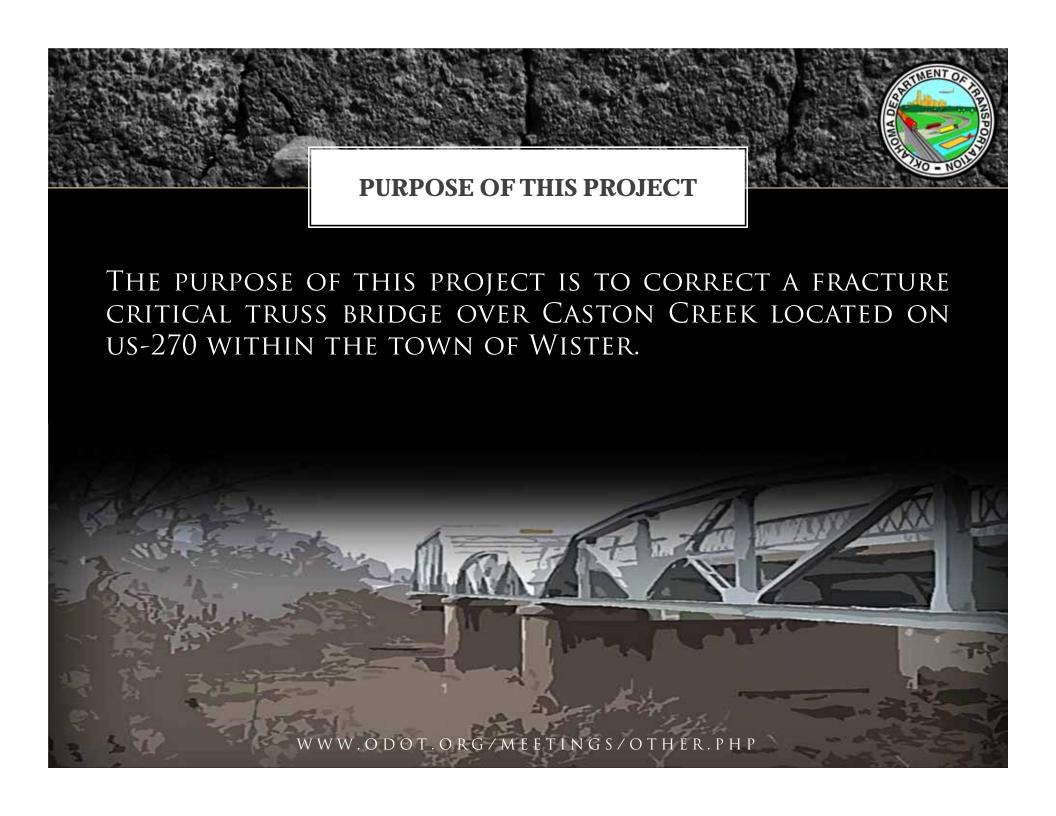
860

BRIDGES:












PROJECT TIMELINE

Information Collection

- TRAFFIC COUNTS
- NEPA SPECIALIST SURVEYS
 - BIOLOGY SURVEYS, WETLAND SURVEYS, NOISE ASSESSMENT, HISTORIC & ARCHEOLOGICAL SURVEYS, SOCIOECONOMIC STUDIES.
- PUBLIC INPUT <u>TODAY'S MEETING</u>
- ANALYZE OPTIONS
 - Design Requirements
 - RIGHT OF WAY NEEDS
 - COSTS
- RECOMMEND OPTION FOR IMPROVEMENT






ENVIRONMENTAL INFORMATION

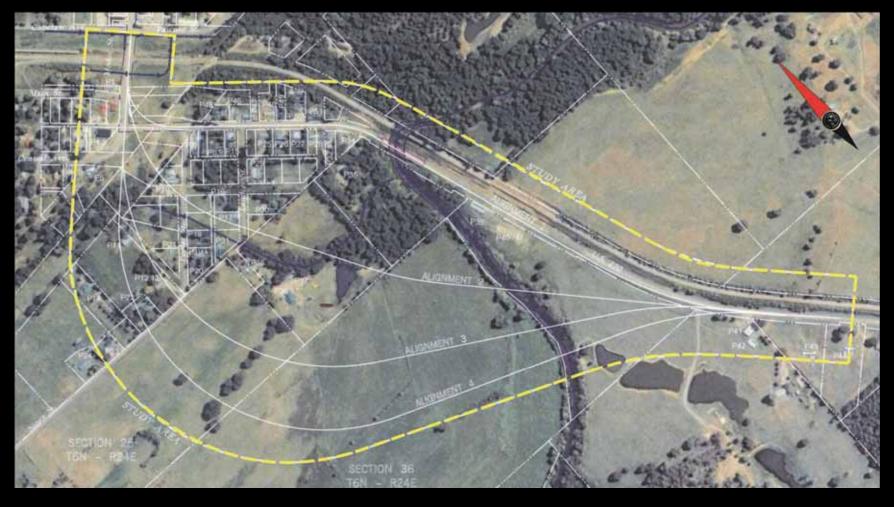
WHAT IS NEPA AND THE ODOT DECISION MAKING PROCESS?


NEPA IS AN ACRONYM FOR THE FEDERAL LAW CALLED THE NATIONAL ENVIRONMENTAL POLICY ACT, ENACTED IN 1969. IN ORDER TO USE FEDERAL FUNDS, A DECISION-MAKING PROCESS THAT BALANCES THE SOCIAL, ECONOMIC, AND ENVIRONMENTAL CONCERNS MUST BE CONDUCTED. PUBLIC INVOLVEMENT AND COMMENTS ARE PART OF THE NEPA PROCESS. THE DEPARTMENT WILL SOLICIT COMMENTS FROM STATE, FEDERAL, TRIBAL, AND LOCAL AGENCIES, AND WILL CONTINUE TO COORDINATE WITH THEM AS NECESSARY. DATA WILL BE COLLECTED ON POTENTIAL ENVIRONMENTAL ISSUES SUCH AS NOISE, WETLANDS, CULTURAL RESOURCES, HISTORIC RESOURCES, PARKS, DISPLACEMENTS OF HOMES OR BUSINESSES, ETC., TO EVALUATE POTENTIAL IMPACTS OF THE PROPOSED IMPROVEMENTS. ECONOMIC IMPACTS SUCH AS CONSTRUCTION COSTS, ESTIMATED RIGHT-OF-WAY, AND UTILITY COST DATA WILL ALSO BE EVALUATED. THIS INFORMATION IS UTILIZED TO MAKE SOUND DECISIONS IN TRANSPORTATION IMPROVEMENTS.

EXAMPLES OF ITEMS CONSIDERED DURING PROJECT DEVELOPMENT

- BIOLOGICAL & WATER RESOURCES
- ARCHEOLOGICAL & HISTORIC PROPERTIES
- HAZARDOUS WASTE/LEAKING UNDERGROUND STORAGE SITES
- NOISE ANALYSIS









CURRENT FACILITY INFORMATION / US-270

CURRENT FACILITY HAS THE FOLLOWING CONCERNS:

- 2-LANE HIGHWAY WITH NO SHOULDERS
- OUTDATED ROADWAY GEOMETRY
- US HIGHWAY RUNS THROUGH TOWN
- INCLUDES 90-DEGREE TURN (IN TOWN)
- POOR SITE DISTANCE AT RAILROAD CROSSING
- Poor drainage
- FRACTURE CRITICAL BRIDGE
- PARALLEL CHANNEL
- Unfavorable creek alignment
- RAILROAD PROXIMITY

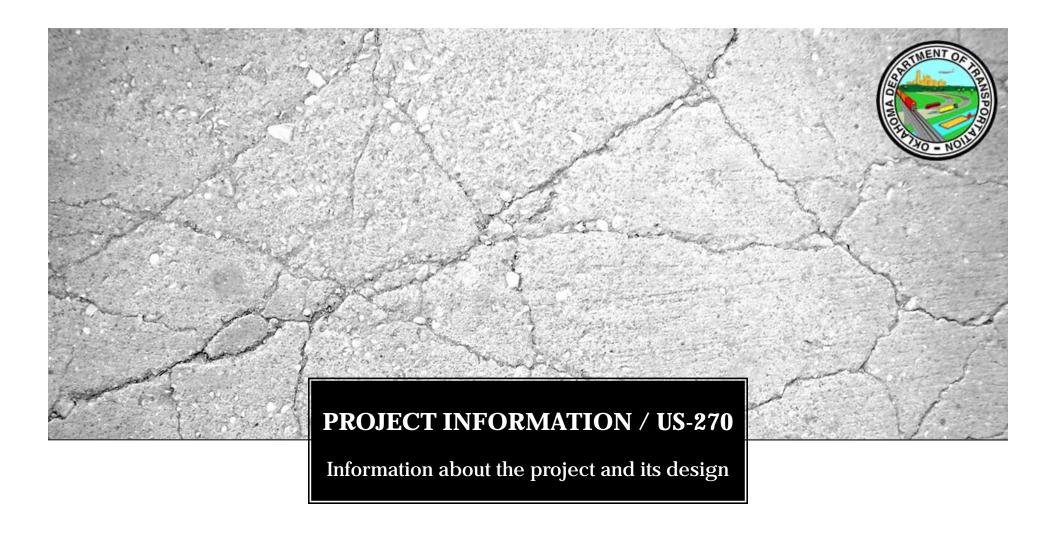
CURRENT ADT (AVERAGE DAILY TRAFFIC) COUNT:

1,700 VEHICLES A DAY, MEASURED 2012











BRIDGE CORRECTION OPTIONS US-270

EXISTING BRIDGE NEEDS TO BE CORRECTED DUE TO:

- FRACTURE CRITICAL STATUS
- HORIZONTAL & VERTICAL ALIGNMENT DEFICIENCIES
- SAFETY CONCERNS
- TRUSS BRIDGE

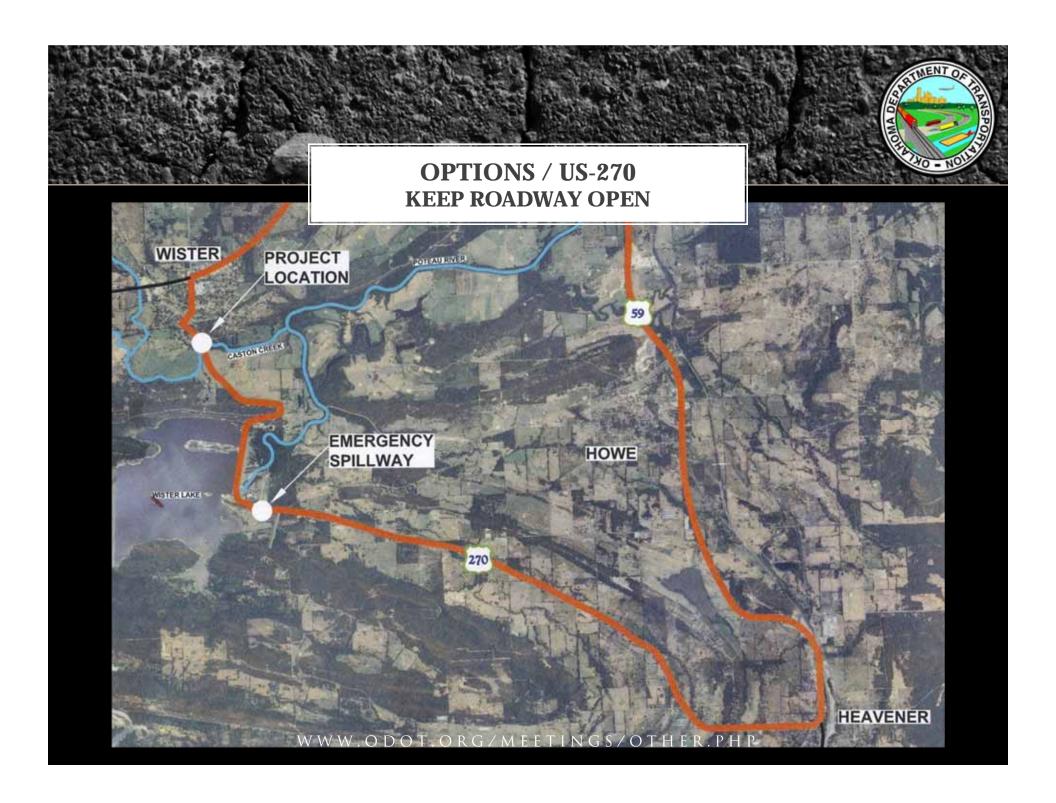
BRIDGE CORRECTION OPTIONS:

- Rehabilitation on Existing Alignment
- Replace on Existing Alignment (Close Road)
- NEW ALIGNMENT



OPTIONS / US-270

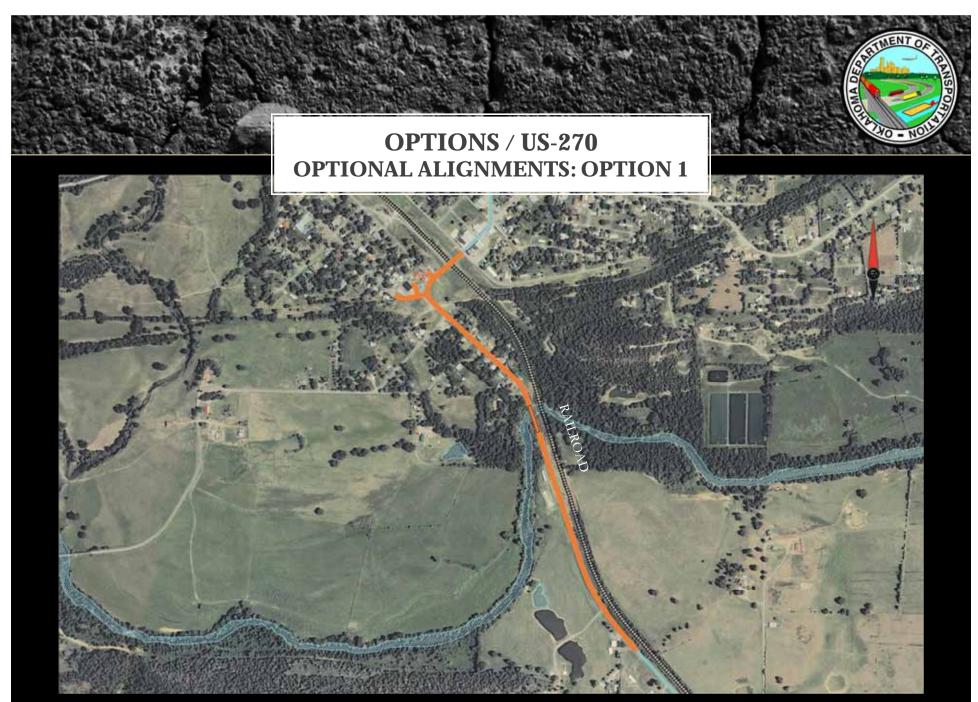
- KEEP ROADWAY OPEN DURING CONSTRUCTION
 - US-270 SOUTH OF WISTER LAKE OVERTOPS WITH FLOODWATERS
 - THE WISTER DAM OVERFLOW
 - If the Caston Creek bridge and roadway is closed the residents in between are trapped
 - ▶ NO EMERGENCY VEHICLE ACCESS
 - Preferred to keep the road open during construction





OPTIONS / US-270

- KEEP ROADWAY OPEN DURING CONSTRUCTION
- OPTIONAL ALIGNMENTS
 - EXISTING ALIGNMENT
 - THREE (3) NEW ALIGNMENTS
- COMPARISON









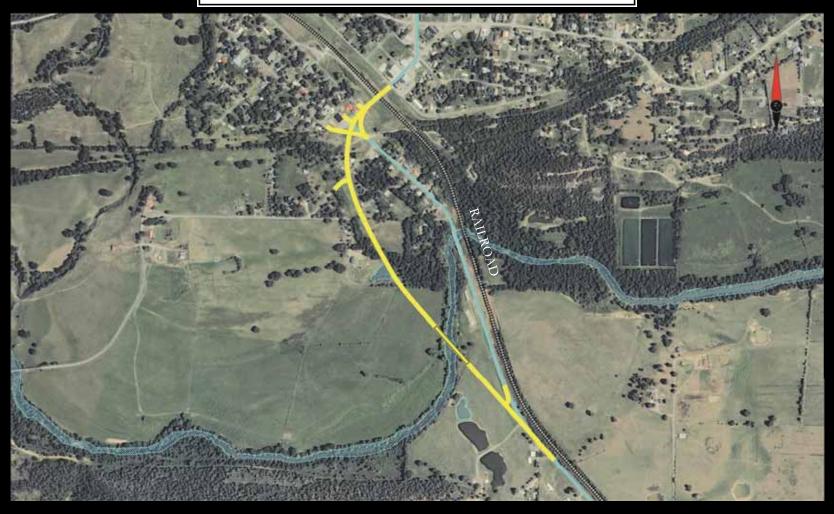
OPTIONS / US-270 OPTIONAL ALIGNMENTS: NEW

EXISTING ALIGNMENT

	P	ROS:		ALIGNMENT 1 (Existing)
	•	IMPROVED ROADWAY WIDTH	Length of Project	4,437 ft
	•	IMPROVED SAFETY FEATURES		
		Improved 90-degree curve	Cost	\$4.6 million
	C	CONS:	No. of Parcels	31
٠		WILL REQUIRE ROAD CLOSURE DURING	Acres of R/W	9.6
		CONSTRUCTION	No. of Structures Impacted	12
	•	WILL HAVE GREATER RESIDENTIAL IMPACTS	Commercial	1
	•	WILL REQUIRE AN INCREASED SEQUENCING PERIOD	Outbuilding	2
	•	WILL RESULT IN LONG TERM EROSION ISSUES	Utilities Impacted	6
	•	NEW BRIDGE WILL BE MORE COSTLY	No. wetlands Impacted	1
	•	RAILROAD PROXIMITY	Acres of Wetlands Impacted	0.46



OPTIONS / US-270 OPTIONAL ALIGNMENTS: OPTION 2





0.72

OPTIONS / US-270 OPTIONAL ALIGNMENTS: NEW

NEW ALIGNMENT			ALIGNMENT 2
PROS: Length of Project			4,687 ft
 KEEPS THE ROAD OF CONSTRUCTION 	OPEN DURING	Cost	\$4.9 million
Eliminates 90-de	GREE TURN	No. of Parcels	33
 PROVIDES PROPER 	DRAINAGE	Acres of R/W	19.6
■ REDUCES IMPACTS	REDUCES IMPACTS	No. of Structures Impacted	4
• REDUCES IMPACTS		Commercial	0
IMPROVED CREEK	CROSSING	Outbuilding	1
CONS:		Utilities Impacted	6
COST		No. wetlands Impacted	2

WWW.ODOT.ORG/MEETINGS/OTHER.PHP

WETLAND IMPACT

Acres of Wetlands Impacted



OPTIONS / US-270 OPTIONAL ALIGNMENTS: OPTION 3





OPTIONS / US-270 OPTIONAL ALIGNMENTS: NEW

	NEW ALIGNMENT		
٠	PROS:	5,028 ft	
	 KEEPS THE ROAD OPEN DURING CONSTRUCTION 	Cost	\$4.7 million
	 Eliminates 90-degree turn 	No. of Parcels	31
	 PROVIDES PROPER DRAINAGE 	Acres of R/W	18.6
	Deputers to the extension	No. of Structures Impacted	4
	REDUCES IMPACTS	Commercial	1
	 IMPROVED CREEK CROSSING 	Outbuilding	1
	CONS:	Utilities Impacted	6
	COST	No. wetlands Impacted	1
	- METLAND LADACTC	Acres of Wetlands Impacted	0.28

WWW.ODOT.ORG/MEETINGS/OTHER.PHP

WETLAND IMPACTS



OPTIONS / US-270 OPTIONAL ALIGNMENTS: OPTION 4





OPTIONS / US-270 OPTIONAL ALIGNMENTS: NEW

 NEW ALIGNMENT 	ALIGNMENT 4	
PROS:	5,712 ft	
 KEEPS THE ROAD OPEN DURING CONSTRUCTION 	Cost	\$4.5 million
Eliminates 90-degree turn	No. of Parcels	28
 PROVIDES PROPER DRAINAGE 	Acres of R/W	19.8
 REDUCES IMPACTS 	No. of Structures Impacted	3
- REDUCES IMIACIS	Commercial	1
 IMPROVED CREEK CROSSING 	Outbuilding	1
CONS:	Utilities Impacted	6
COST	No. wetlands Impacted	2
- MARTIAND IMPACTO	Acres of Wetlands Impacted	0.32

WWW.ODOT.ORG/MEETINGS/OTHER.PHP

WETLAND IMPACTS



OPTIONS / US-270 OPTIONAL ALIGNMENTS






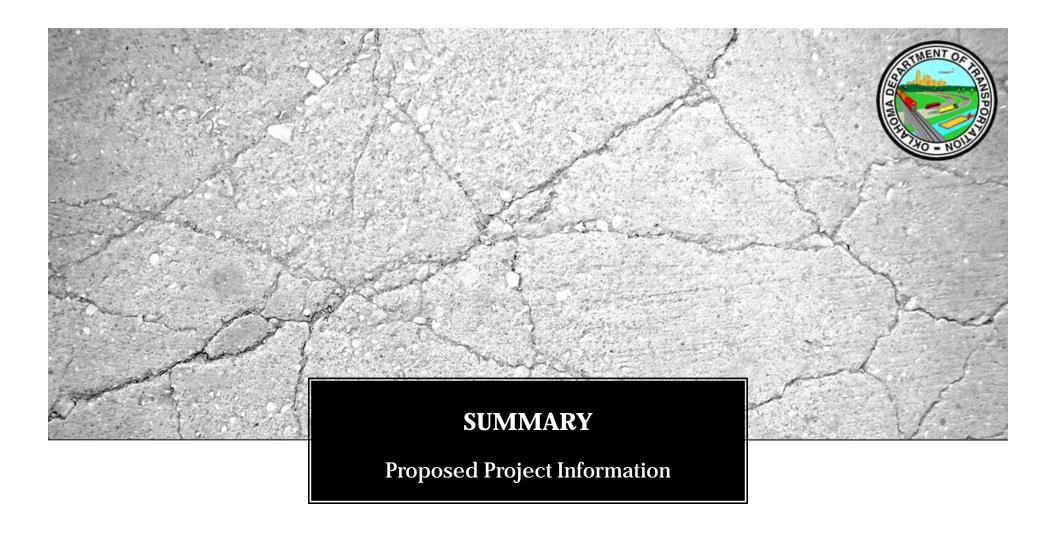
OPTIONS / US-270 COMPARISON

	ALIGNMENT 1 (Existing)	ALIGNMENT 2	ALIGNMENT 3	ALIGNMENT 4
Length of Project	4,437 ft	4,687 ft	5,028 ft	5,712 ft
Cost	\$4.6 million	\$4.9 million	\$4.7 million	\$4.5 million
No. of Parcels	31	33	31	28
Acres of R/W	9.6	19.6	18.6	19.8
No. of Structures Impacted	12	4	4	3
Commercial	1	0	1	1
Outbuilding	2	1	1	1
Utilities Impacted	6	6	6	6
No. wetlands Impacted	1	2	1	2
Acres of Wetlands Impacted	0.46	0.72	0.28	0.32











SUMMARY

RECONSTRUCTION

- HIGHWAY RECONSTRUCTION TO INCLUDE TWO 12' LANES WITH 8'
 PAVED SHOULDERS AND A PORTION IN TOWN WITH CURB & GUTTER
- IMPROVED SAFETY FEATURES
- REPLACEMENT OF BRIDGE STRUCTURE WITH NEW STATE OF THE ART BRIDGE STRUCTURE AT CASTON CREEK
- PROJECT TO BE CONSTRUCTED UNDER TRAFFIC WITH OPTIONS 2 THROUGH 4 (NO ROAD CLOSURE)
- TOTAL ESTIMATED PROJECT COST:
 - \$5.0 MILLION



SUMMARY

- RIGHT OF WAY & UTILITY RELOCATION:
 - PROJECTED TO START BY 2016
- CONSTRUCTION:
 - PROJECTED TO START BY 2019
- FUTURE ADT (AVERAGE DAILY TRAFFIC) COUNT:
 - ESTIMATED AT 2,300 VEHICLES A DAY BY 2032





ODOT PUBLIC MEETINGUS-270 IN WISTER, OK

http://www.odot.org/meetings/other.php

