US-60 in Washington, Nowata, and Craig Counties







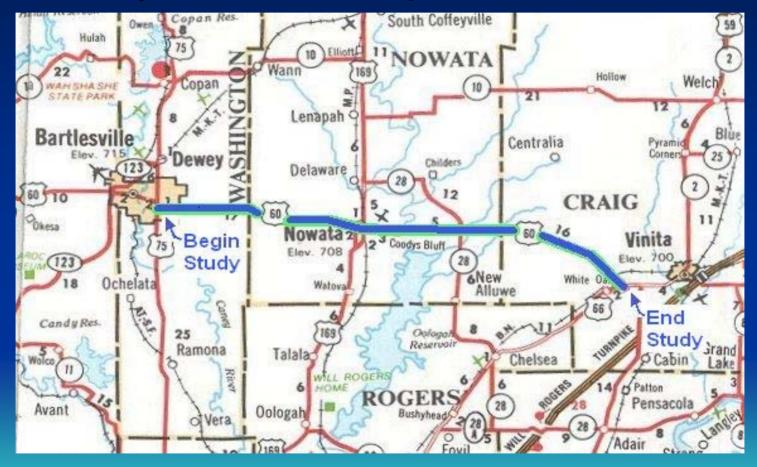
Eagle Environmental Consulting, Inc.

TONIGHTS MEETING:

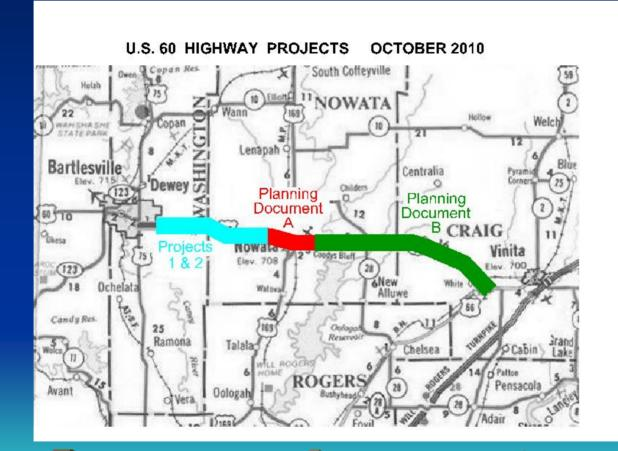
Update Project Status

- Bartlesville to Nowata
- Nowata
- Nowata to SH-66

US-60 CORRIDOR May 2005 to September 2010



US-60 CORRIDOR Revised in September 2010



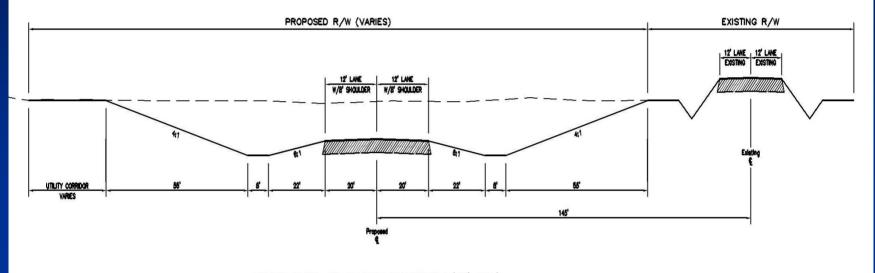
Segment 1 (CE-3)

- From existing 4-lane to County Road 4100
- 2 projects currently programmed
 - Existing 4-lane to County line
 - County line to existing "Super 2-lane"
- "North Modified" is the preferred alternative
- Updated NEPA studies required

Segment 1 Updated NEPA Studies

- Tribal Involvement
- Cultural Resources
- Archeological
- Wetland delineation / Biological
- Hazardous Waste
- Right-of-way / Relocations
- Noise
- Areas outside original study corridor

2-LANE ON OFFSET ALIGNMENT



SUPER 2 ON AN OFFSET ALIGNMENT (10' CUT)

Segment 2 (Planning Study A)

- County Road 4100 to 4170 (Nowata)
- No projects programmed thru 2018
- "Blue alignment" best meets project goals
- Future detailed study required

Segment 3 (Planning Study B)

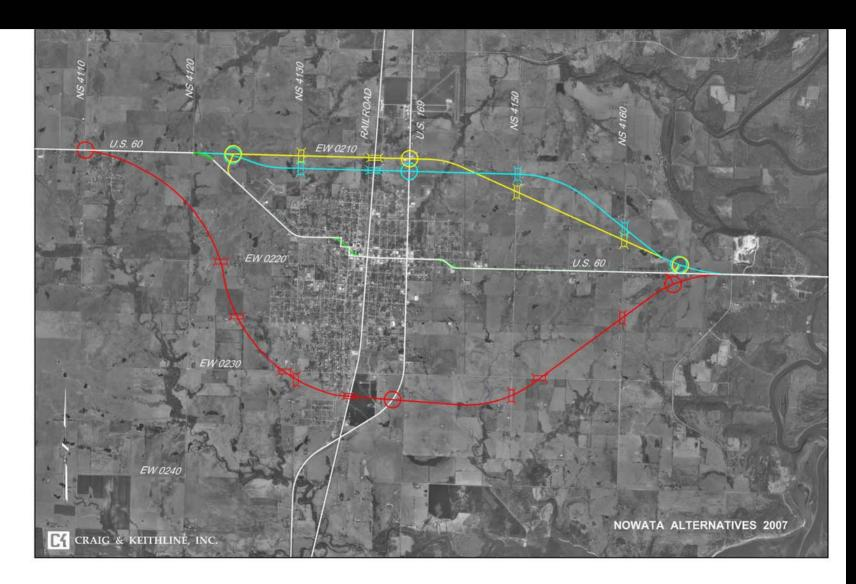
- County road 4170 to SH-66
- No roadway projects programmed thru 2018
- "North alignment" best meets project goals
- Future detailed study required
- Madden Creek Bridge / Railroad Bridge

Segment 2 (Planning Study A)

Nowata (3 previous meetings)

- May 5, 2005
- June 5, 2007
- January 24, 2008

5 Options (June 2007)



2 Options (January 2008)



Blue Option (January 2008)



Study Area (February 2008)



WE WOULD LIKE TO THANK ODOT AND THE CITIZENS IN ATTENDANCE TONIGHT FOR THE OPPORTUNITY TO PROVIDE THIS INFORMATION.

OPEN FOR QUESTIONS

Study Area (February 2008)



