WELCOME

S.H. 28 PROJECT
Oklahoma Department of Transportation
Public Hearing
Mayes County, OK
08/17/2010 @ 6:00pm – Pensacola, OK

Purpose of this Hearing

The purpose of this hearing is to present the findings of the Environmental Assessment (EA). The EA documents the project's purpose and need; the range of alternatives considered (including the Preferred Alternative); the social, economic, and environmental effects of the alternatives; and the Agency coordination and Public Involvement activities conducted as part of the EA.



Purpose of this Hearing

Public hearing to solicit public comment on proposed improvements to SH 28 from the intersection of US 69/SH 28 in Adair, east approximately 13 miles to the intersection of SH 82/SH 28 in Langley. The initial improvements will address safety issues and bridge replacements for an improved two (2) lane facility, with four (4) lane sections in the cities of Adair, Pensacola, and Langley.

Purpose of this Project

The purpose of this project is to improve SH-28 from the intersection of US-69/SH-28 in Adair, east approximately 13 miles to the intersection of SH-82/SH-28 in Langley, Mayes County. This project will address safety issues and bridge replacements for an improved 2 lanes with shoulders and 4 lane sections thru Adair, Pensacola, and Langley.



Copies of the EA are available for public inspection on the ODOT website:

http://www.okladot.state.ok.us/meetings/other.htm as well as at the following locations:

Adair Town Hall 533 East Main Street Adair, OK 74330

Langley City Hall 324 West Osage Ave Langley, OK 74350



Copies of the EA are available for public inspection at the following locations:

Langley Public Library 3rd and Osage Langley, OK 74350

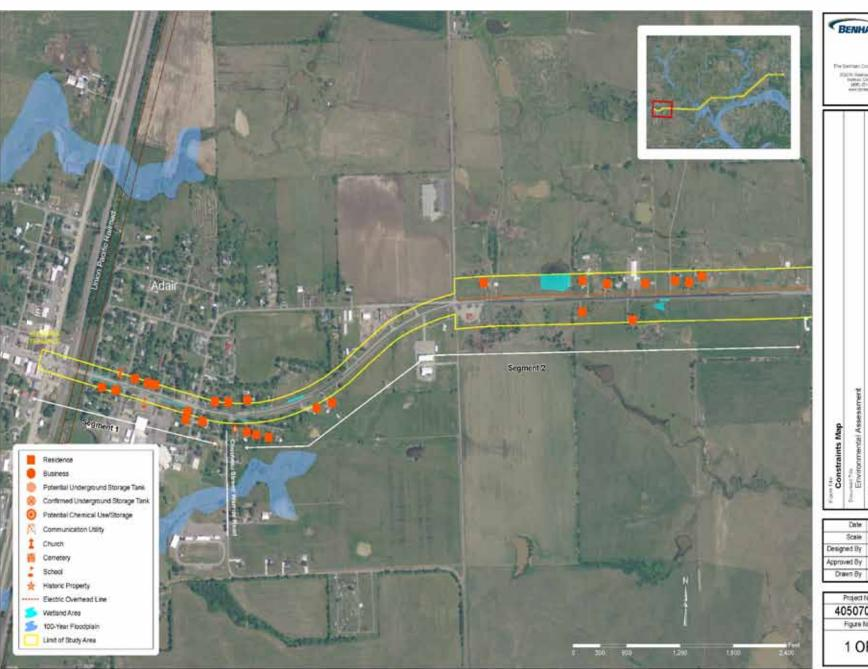
ODOT Division VII Headquarters 4002 N. Mingo Valley Expressway Tulsa, OK 74116



Environmental Constraints

Information about the Environmental Constraints.





BENHAM

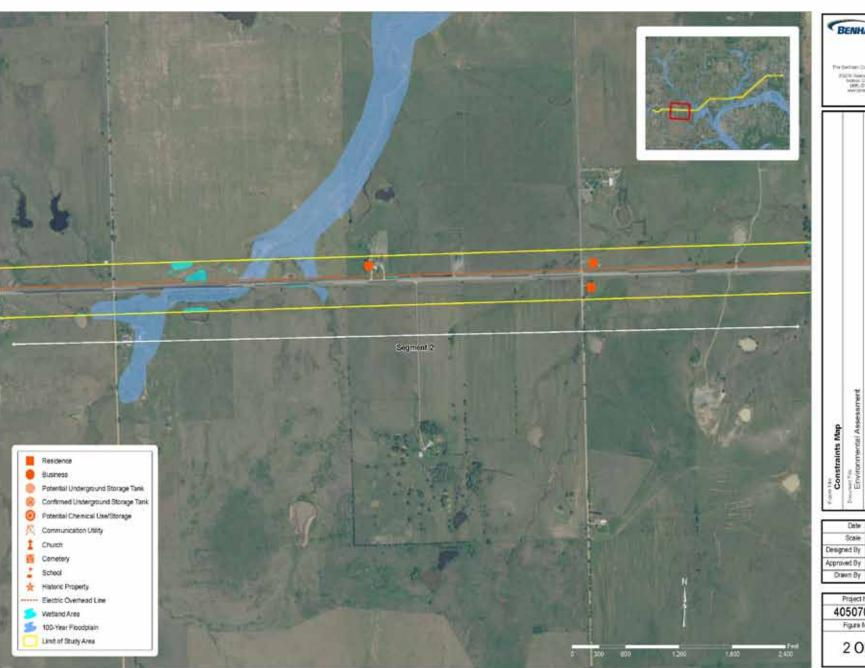
Constraints Map	nonmental Assessn	Homa Department	28, Adair to Langle
3	Division	8	HS SH
	Date	7/22/	2010
Scale		As S	hown
gr	ed By	D	A

Project	Number
40507	700301
Figure	Number .

Drawn By

DA

TS





Constraints Map	Окалога Departme	SH 28, Adair to Lang
Dete:	7/22/	2010
Scale Designed By	As Si	hown A

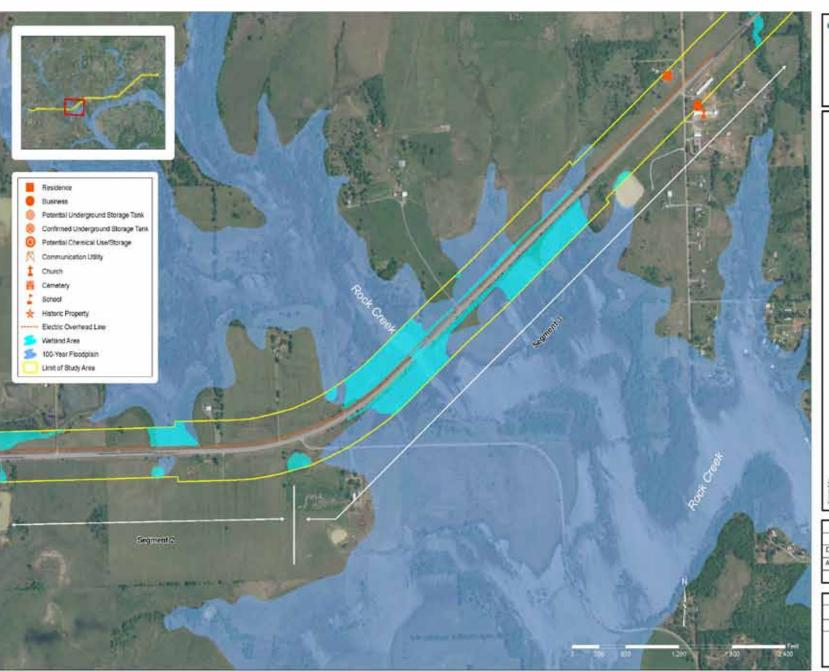
ent of Transportation

	Project Number	
4	050700301	
	Figure Number	

Drawn By

DA

TS



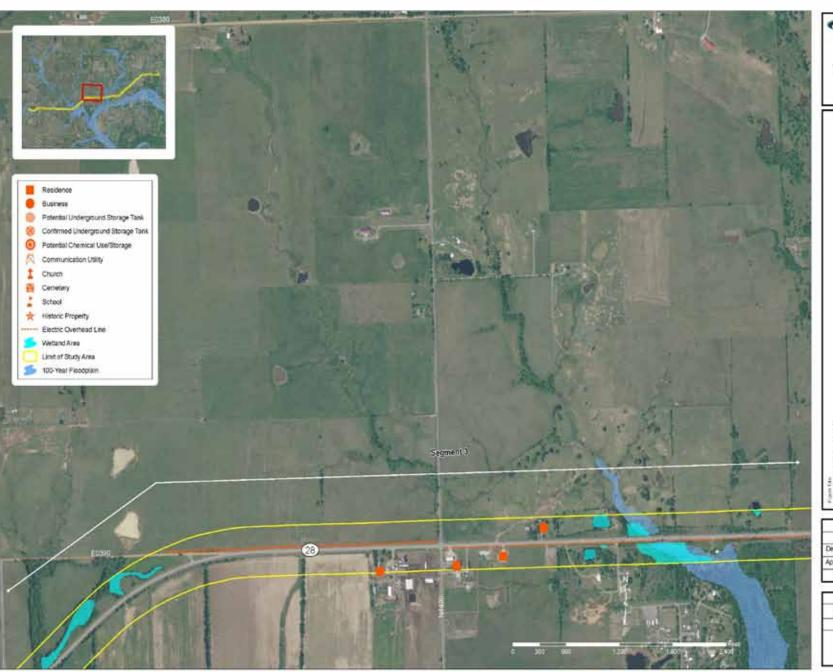
BENHAM

(COO'N Reserver, State 36) framus CH 70022 year, 25-309

Constraints Map	Documental Assessment	Chiahoma Department o
=	Date	7/22/2
	Scale	As Sh
sign	ned By	DA
pro	red Dv	DV

Project Number	_
4050700301	
Figure Number	

Drawn By

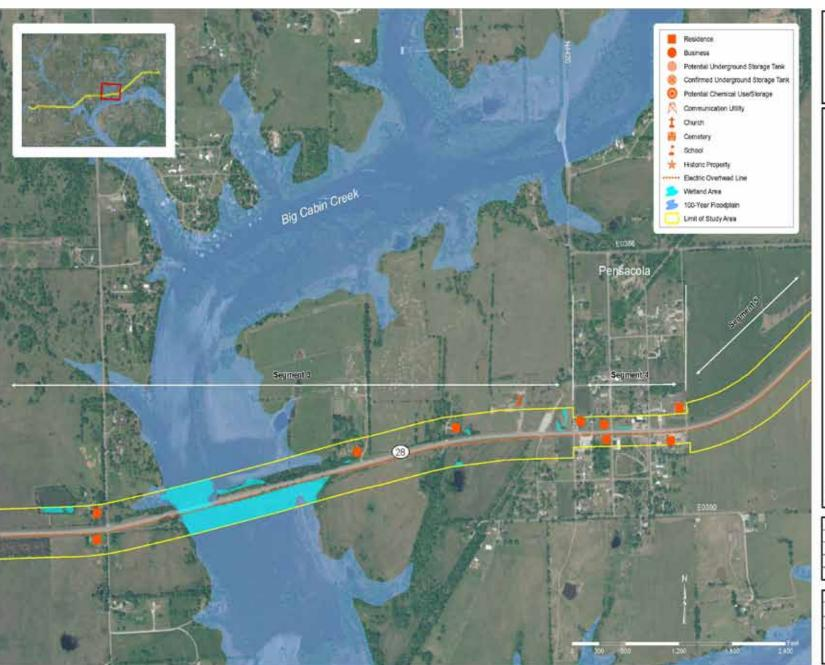


BENHAM

(COO'N Reserver, State 36) framus CH 70022 year, 25-309

Date	7/22/2010
Scale	As Shown
Designed By	DA
Approved By	DA
Drawn By	TS

4050	70030
1000	10000



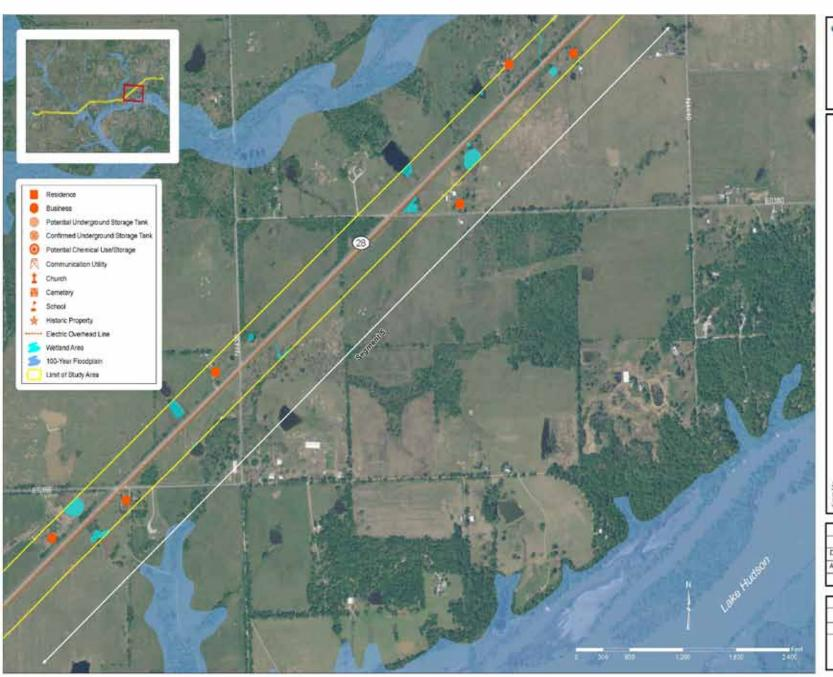


Fire Section Completes U (COCY) Represent State 285 features CH 70572 (405, ID-309)

Constraints Map	Environmental Asse	Oktahoma Departm	Special and Associated and
Ξ	Date	7/22/	201
	Scale	As St	
esigned By		D	A
pro	red By	D	A.
Dri	eve By	75	ē.

the address of the	LIM
Approved By	DA
Drawn By	TS
Project Nu	mber

4050700301 Figure Number



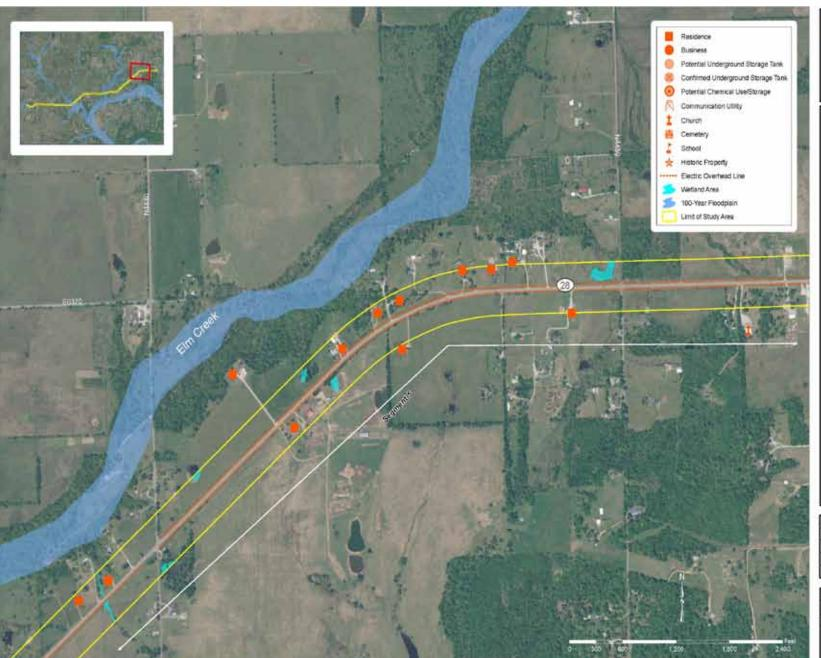
BENHAM

Pre-Demant Completes U. (COCH Research State 20) feature CK 70072 (405, ID-2009

s Map	Environmental Assessment	Oktahoma Department of Transportation	SH 28 Adalito applied
Constraints Map	Document to Environme	CKähoma	SH 28 Ac
	Date	7/22/	201 how A
	Scale and Dir	As S	how
-	red By		M.
CARLETON	HELD DAY	1 10	468

Pt	dect	Nur	nter	-
405	507	700	301	
- 1		Abo	24	

Drawn By



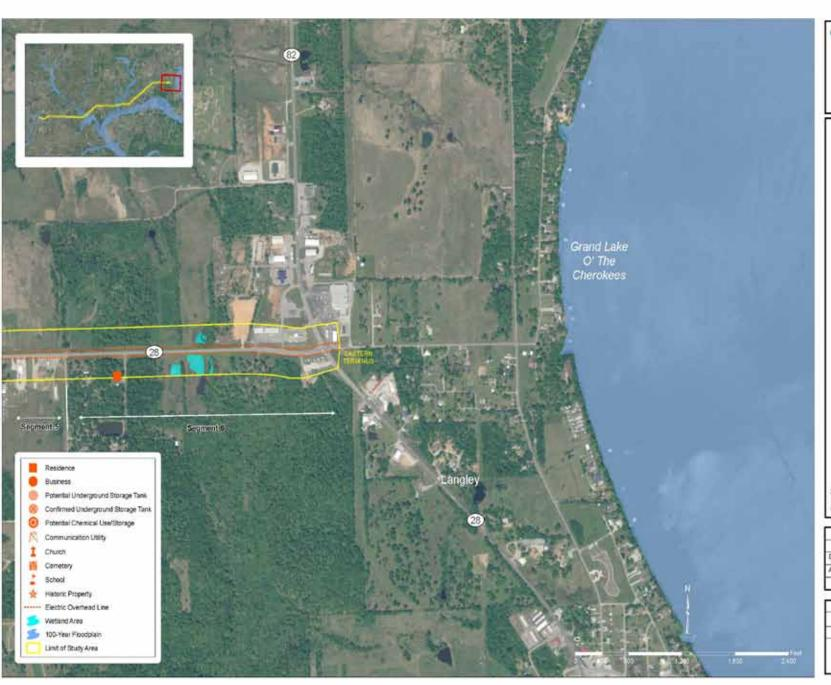


(COO'N Reserver, State 38) from ac Cir. 76/02 469, C1-369 env. 30/000.00.

onstraints Ma	ronmental /	thoms Dep
5	Date	7/22/
Ž	Scale	As Si
-	at The	- 0

Designed By	DA
Approved By	DA
Drawn By	TS

4050700301
Figure Number





(COO'N Reserver, State 38) formac Cir. 76/02 year, 25-309 www.common.com

Constraints Map	Double 11st Environmental Assessment	Citations Department of Tr	SH 28, Adair to Langley
\equiv	Date	7/22/	2010
	Scale	As Si	nown
Design	ed By	D	A.
Approved By		D	A.

Project Number	
4050700301	
Figure Number	

TS

Drawn By

Current Conditions

Information about the current conditions of the road today.











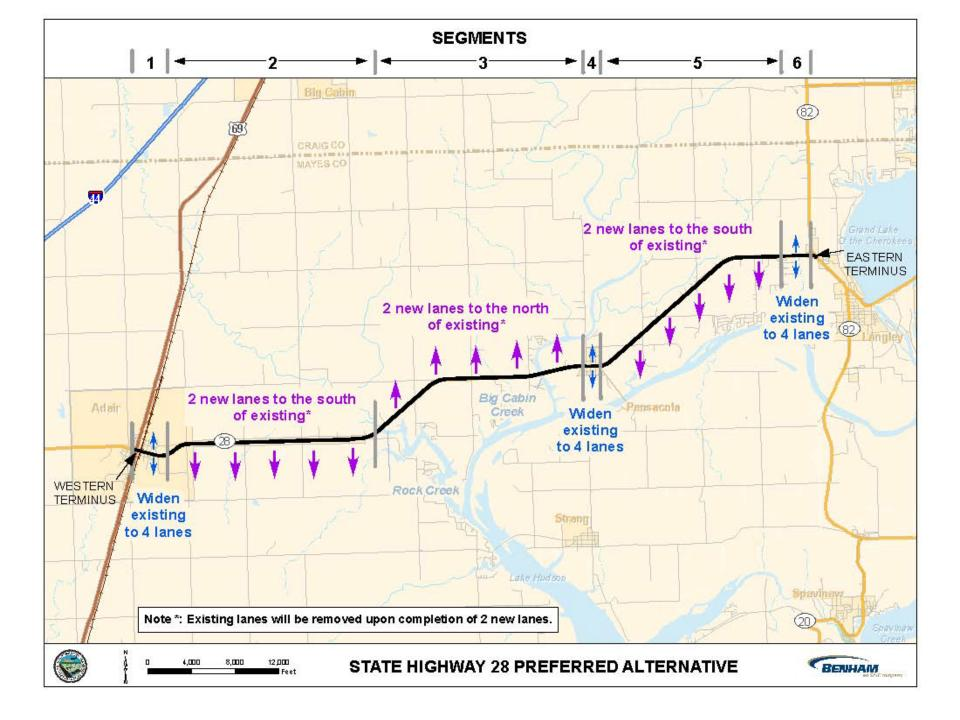




Introduction to the Project

Information about the location and the projects.






SH 28 SEGMENT DESCRIPTIONS

Segment	Description
1	0.5 miles long; junction of US 69 and SH 28 in Adair to Chouteau Street (a.k.a. Warrior Road)
2	3.5 miles long; Chouteau Street to just west of Rock Creek Bridge, near the junction of SH 28 and E0400
3	3.5 miles long; just west of the SH 28/E0400 junction to Rogers Avenue in Pensacola
4	0.25 miles long; Rogers Avenue to McClinock Avenue in Pensacola
5	3.5 miles long; McClinock Avenue to NS 4455
6	0.6 miles long; NS 4455 to the junction of SH 28 and SH 82 in Langley











Right of Way



QUESTIONS?

Questions or comments about the project.



THANKYOU

Thank you for attending the Oklahoma Department of Transportations Public Involvement Hearing. Please remember to turn in your comment forms before you leave, or fill it out online before the deadline to help save paper!