APPENDIX A REGULATORY DATABASE AND SITE MAPS



RADIUS REPORT

Property: US 70 Study-McCurtain County

Prepared For:

Carter & Burgess - Dallas

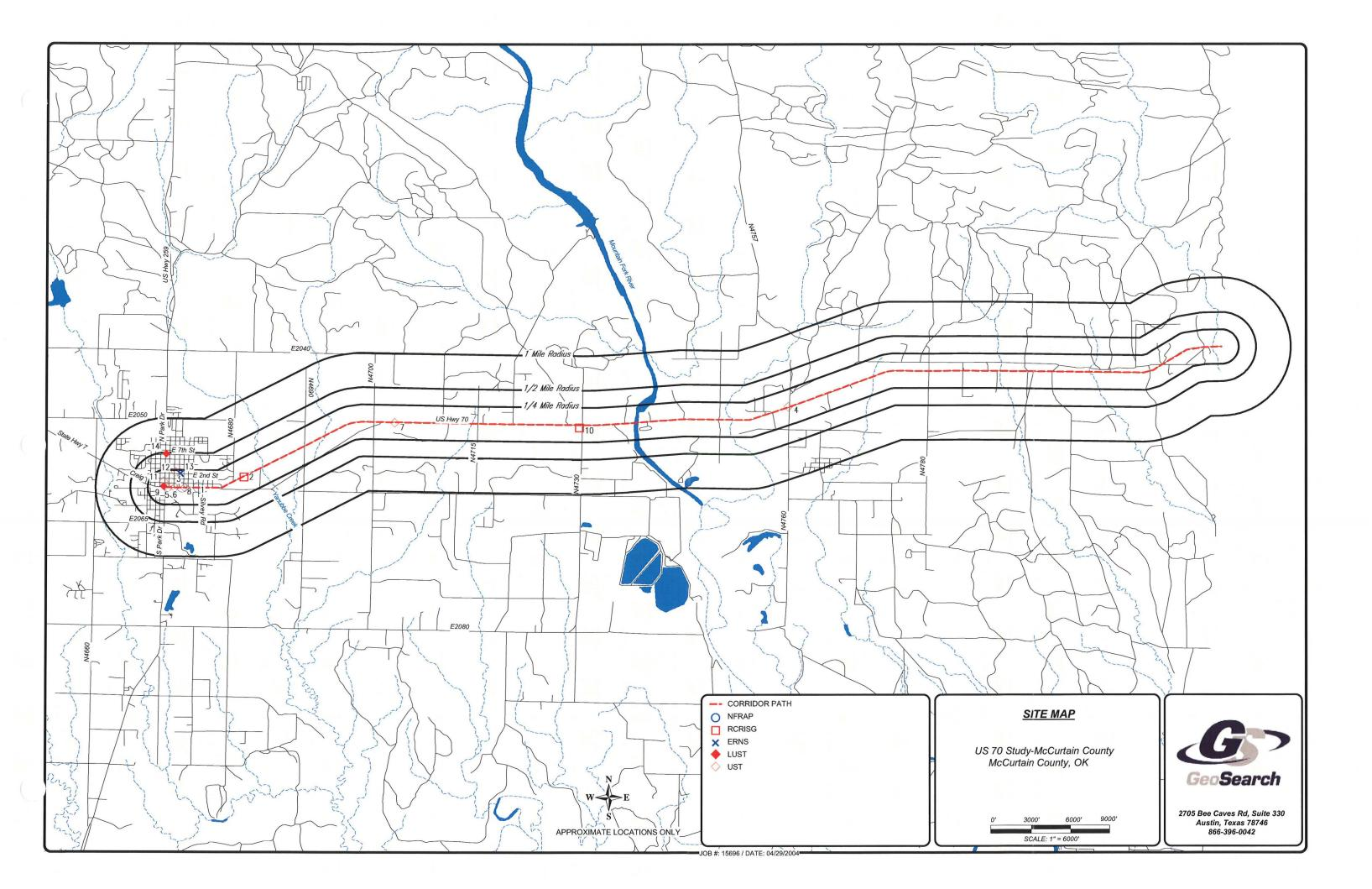
Job #: 15696 / Date: 04/29/04

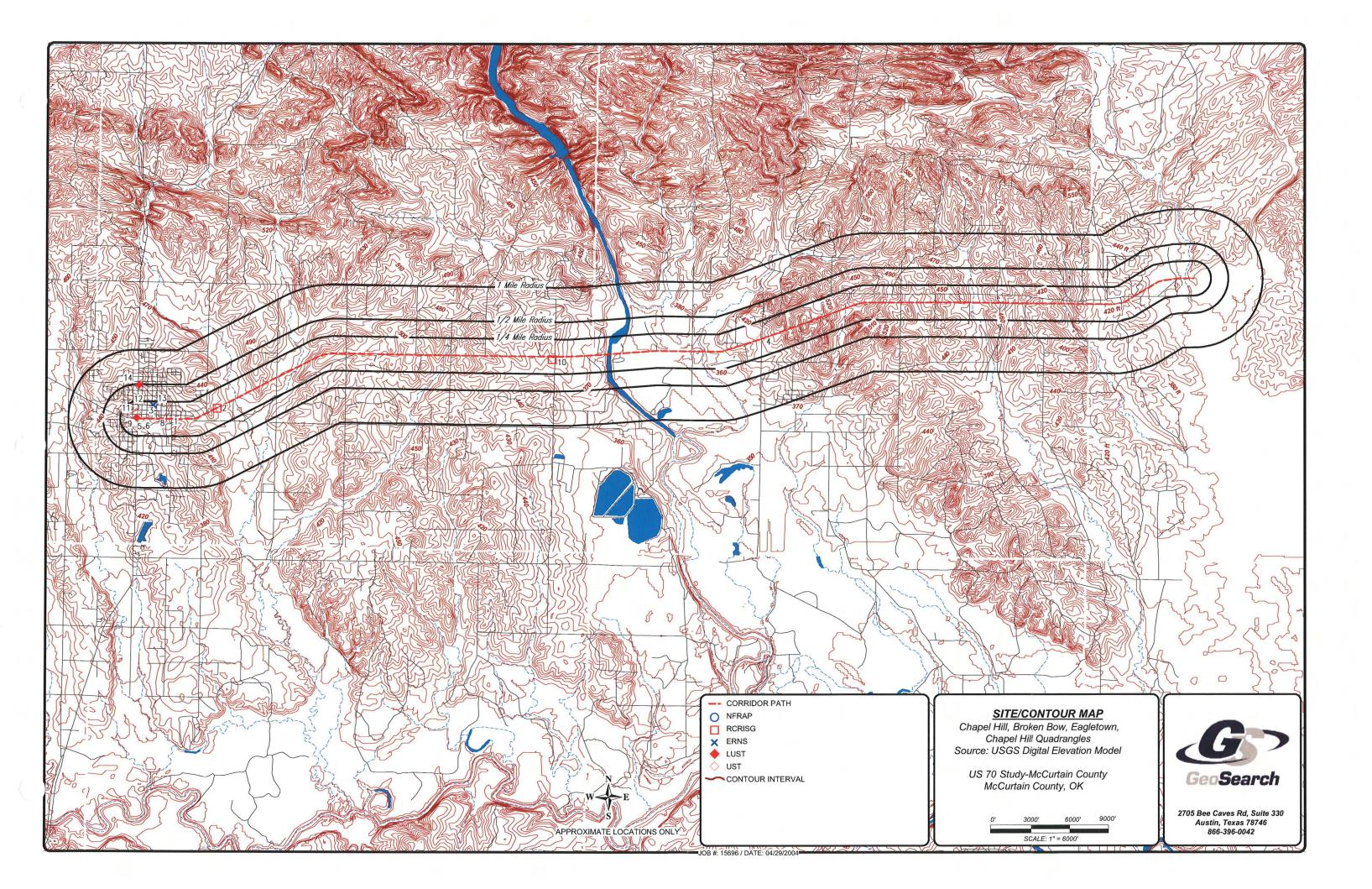
GeoSearch database findings summary

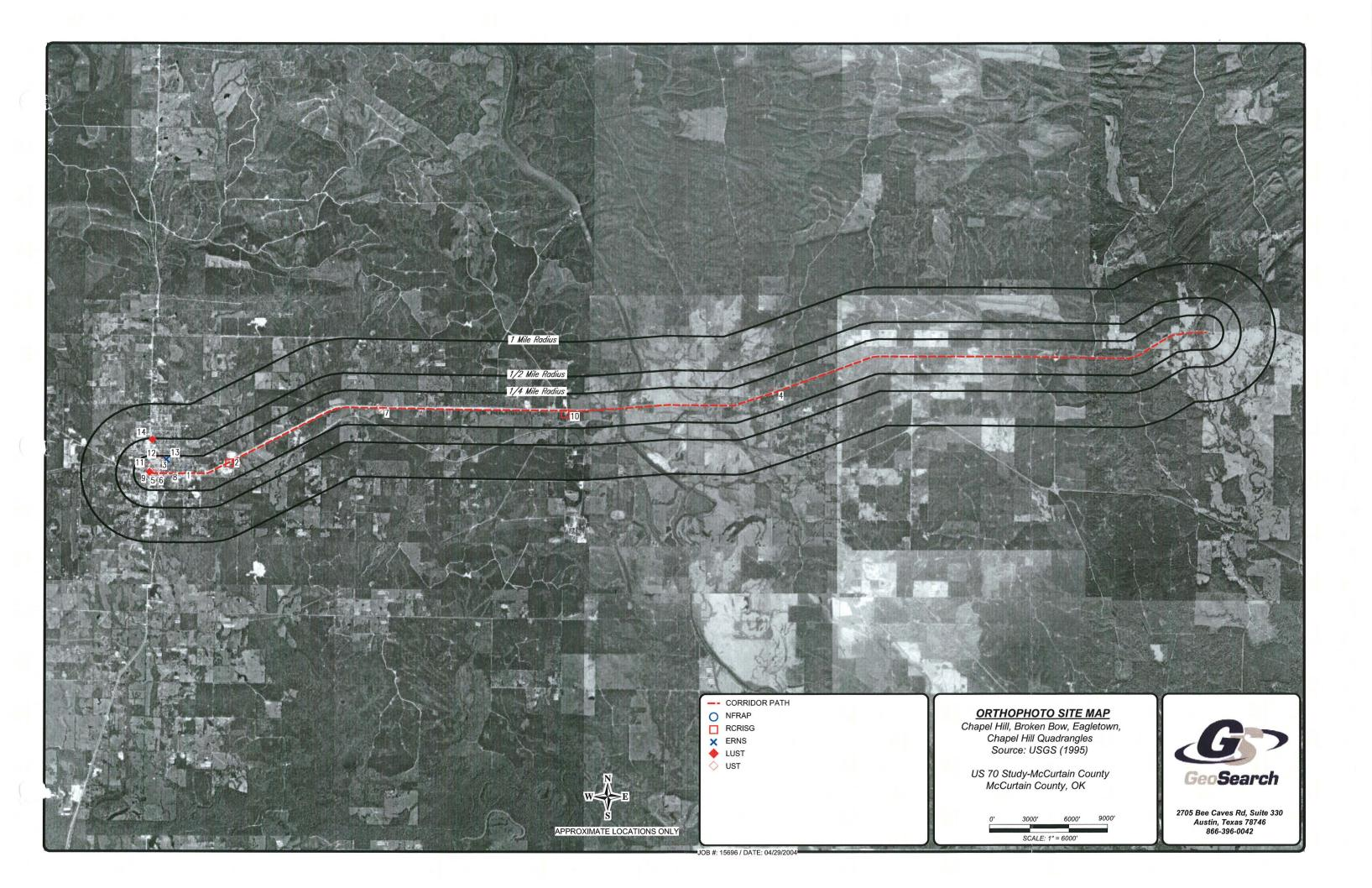
| DATABASE | ACRONYM | LOCA- TABLE | UNLOCA- TABLE | SEARCH RADIUS |
|---|---|----------------|------------------|--|
| | | | | 4923792775547645676767676666666666666666666666 |
| NATIONAL PRIORITY LIST | NPL | 0 | 0 | 1.000 mi |
| DELISTED NATIONAL PRIORITY LIST | DNPL | 0 | 0 | 1.000 mi |
| RECORDS OF DECISION | RODS | 0 | 0 | 1.000 mi |
| COMPREHENSIVE ENVIRONMENTAL RESPONSE, COMPENSATION & LIABILITY INFORMATION SYSTEM | CERCLIS | 0 | 1 | 0.500 mi |
| NO FURTHER REMEDIAL ACTION PLANNED | NFRAP | 2 | 0 | 0.500 mi |
| RESOURCE CONSERVATION & RECOVERY ACT INFORMATION SYSTEM - CORRECTIVE ACTION | RCRISC | 2 | 0 | 0.100 mi |
| RESOURCE CONSERVATION & RECOVERY ACT INFORMATION SYSTEM - TREATMENT, STORAGE & DISPOSAL | RCRIST | 0 | 0 | 0.500 mi |
| RESOURCE CONSERVATION & RECOVERY ACT INFORMATION SYSTEM - GENERATOR / HANDLER | RCRISG | 3 | 1 | 0.250 mi |
| EMERGENCY RESPONSE NOTIFICATION SYSTEM | ERNS | 1 | 0 | 0.250 mi |
| STATE | | | | |
| VOLUNTARY CLEANUP PROGRAM | VCP | 0 | 0 | 0.500 mi |
| SOLID WASTE FACILITIES | SWF | 0 | 0 | 0.500 mi |
| LEAKING UNDERGROUND STORAGE TANKS | LUST | 3 | 4 | 0.500 mi |
| UNDERGROUND STORAGE TANKS | UST | 17 | 29 | 0.250 mi |
| | 52990066690910300097663046696666666666666666666666666 | 28 | 35 | |

Disclaimer - The information provided in this report was obtained from a variety of public sources. GeoSearch cannot insure and makes no warranty or representation as to the accuracy, reliability, quality, errors occurring from data conversion or the customer's interpretation of this report. This report was made for the exclusive use by GeoSearch for its clients only. Therefore, this report may not contain sufficient information for other purposes or parties. GeoSearch and its partners, employees, officers and independent contractors cannot be held liable for actual, incidental, consequential, special or exemplary damages suffered by a customer resulting directly or indirectly from any information provided by GeoSearch.









GeoSearch Environmental Data Services

REPORT SUMMARY OF LOCATABLE SITES

Appearing on the Location Map, these sites are referenced by Map ID #, Database Name, Site ID#, Site Name, Address, City, Zip Code and Distance from Site (miles).

| | DATABASE | | | | | | |
|---|----------|--------------|-----------|--|---------------------------------------|------------|----------|
| | TYPE: | SITE ID#: | DISTANCE: | SITE NAME: | ADDRESS: | CITY: | ZIP CODE |
| 1 | NFRAP | OKD007335524 | | THOMASON LUMBER CO | S OF HWY 70 ON HUFFMAN 1/2 MI | BROKEN BOW | 74728 |
| 1 | RCRISC | OKD007335524 | | THOMASON LUMBER & TIMBER CO | SILVEY ROAD HWY 70 EAST | BROKEN BOW | 74728 |
| 1 | RCRISG | OKR000018044 | | L D MCFARLAND CO | SILVEY ROAD N SIDE OF PROPERTY HWY | BROKEN BOW | 74728 |
| 1 | UST | 4502995 | | THOMASON LUMBER & TIMBER CO | HWY 70 EAST | BROKEN BOW | 74728 |
| 1 | UST | 4510445 | | FFP #526 | 605 MARTIN LUTHER KING DR | BROKEN BOW | 74728 |
| 2 | RCRISG | OKD981900699 | 0.01 W | JIMMY TUCKER TRUCKING INC. | .25M E OF TOWN ON HWY 70 E | BROKEN BOW | 74728 |
| 2 | UST | 4503093 | 0.01 W | JIMMIE TUCKER TRUCKING, INC. | HWY 70 EAST P.O. BOX 428 | BROKEN BOW | 74728 |
| 3 | LUST | 4510567 | 0.01 NW | STAFFORD GRO | 210 E CRAIG | BROKEN BOW | 74728 |
| 3 | NFRAP | OKD053128492 | 0.01 W | HUFFMAN WOOD PRESERVING CO INC-LAGOONS | 1/4 MI E OF HWY 3 ON HWY 70 | BROKEN BOW | 74728 |
| 3 | RCRISC | OKD053128492 | 0.01 W | HUFFMAN WOOD PRESERVING CO INC | HWY 70 E | BROKEN BOW | 74728 |
| 3 | UST | 4513261 | 0.01 NW | LARRY'S GARAGE | 220 MARTIN LUTHER KING BLVD | BROKEN BOW | 74728 |
| 3 | UST | 4504517 | 0.02 NW | LEWIS TOTAL | 200 E. CRAIG RD. | BROKEN BOW | 74728 |
| 4 | UST | 4511997 | 0.01 W | K & K COUNTRY STORE | HWY 70 9 MI E OF BROKEN BOW | EAGLETOWN | 74734 |
| 5 | UST | 4508878 | 0.02 SW | BINGER OIL CO, INC | 215 W CRAIG RD | BROKEN BOW | 74728 |
| 5 | UST | 4508881 | 0.02 SW | TOMMY'S FOUR WAY CONOCO | 217 WEST CRAIG ROAD | BROKEN BOW | 74728 |
| 6 | UST | 4508441 | 0.02 NW | TEXAS, OKLAHOMA AND EASTERN R.R | 102 EAST CRAIG ROAD | BROKEN BOW | 74728 |
| | | | | | | | |



GeoSearch Environmental Data Services

REPORT SUMMARY OF LOCATABLE SITES

Appearing on the Location Map, these sites are referenced by Map ID #, Database Name, Site ID#, Site Name, Address, City, Zip Code and Distance from Site (miles).

| | DATABASE TYPE: | SITE ID#: | DISTANCE: | SITE NAME: | ADDRESS: | CITY: | ZIP CODE |
|------------------|-------------------|--------------|---|---|-------------------------------------|--|--|
| 7 | UST | 4513492 | 0.02 SW | TRIPLE M SUPPLY | 2 1/2 M E OF BROKEN BOW ON HWY 7 | BROKEN BOW | 74728 |
| 8 | UST | 4504498 | 0.02 SW | EZ MART STORE#95 | 305 CRAIG RD. | BROKEN BOW | 74728 |
| 9 | LUST | 4500121 | 0.03 NW | BROKEN BOW SHORT STOP | 21 N PARK | BROKEN BOW | 74728 |
| 9 | UST | 4500121 | 0.03 NW | BROKEN BOW SHORT STOP | 21 N PARK | BROKEN BOW | 74728 |
| 9 | UST | 4508880 | 0.03 NW | B B TRUCK STOP | 5 MI N OF BROKEN BOW ON US 259 | BROKEN BOW | 74728 |
| 10 | RCRISG | OKD987085321 | 0.03 SW | THOMAS MACHINE & MOTOR SUPPLY | HWY 70 E 6 M S SIDE RD | BROKEN BOW | 74728 |
| 10 | UST | 4501109 | 0.03 SW | THOMAS SERVICE STATION | 6 MI E HWY 70 | BROKEN BOW | 74728 |
| 11 | UST | 4504485 | 0.09 NW | EZ MART STORE#3 | 101 N PARK DR | BROKEN BOW | 74728 |
| 12 | UST | 4508752 | 0.22 N | BROKEN BOW OFFICE & OPER CTR | 110 E 3RD | BROKEN BOW | 74728 |
| 13 | ERNS | 95292336 | 0.22 N | y var za zadobile Galila Baliler I. na let e de les bilandoles don such de la constructivat a de la constructiv | 204 EAST THIRD STREET | BROKEN BOW | in hall of the School of School Association and School of School o |
| 14 | LUST | 4512044 | 0.49 N | BURKES CONVENIENCE STORE | 702 N. PARK DRIVE | BROKEN BOW | 74728 |
| 1966642664664324 | | | 1943. Die 1977 Westlichen Beitre Gestlichter ein der Können eine Kommen | | | 67 et 11 1 1 1 1 1 1 1 1 1 1 1 1 1 1 1 1 1 | |



MAPID# 1

SITE INFORMATION

EPA ID#: OKD007335524 NAME: THOMASON LUMBER CO ADDRESS: S OF HWY 70 ON HUFFMAN 1/2 MI BROKEN BOW, OK 74728 CONTACT/ PHONE: NOT REPORTED NON NPL STATUS: NF - NFRAP FEDERAL FACILITY CODE N - Not a Federal Facility OWNERSHIP TYPE CODE: OH - Other

SITE DESCRIPTION

NOT REPORTED

ACTIONS

TYPE: **DS - DISCOVERY** RESPONSIBLE ORGANIZATION: **F - EPA Fund-Financed** START DATE: **NOT REPORTED** COMPLETION DATE: **11/01/1980**

TYPE: **PA - PRELIMINARY ASSESSMENT** RESPONSIBLE ORGANIZATION: **S - State, Fund Financed** START DATE: 09/01/1980 COMPLETION DATE: 09/01/1980

TYPE: SI - SITE INSPECTION RESPONSIBLE ORGANIZATION: F - EPA Fund-Financed START DATE: 12/01/1980 COMPLETION DATE: 12/01/1980

TYPE: VS - ARCHIVE SITE RESPONSIBLE ORGANIZATION: EP - EPA In-House START DATE: NOT REPORTED COMPLETION DATE: 09/29/1994

MAPID# 3 Distance from Property: 0.01 mi. W

SITE INFORMATION

EPA ID#: OKD053128492 NAME: HUFFMAN WOOD PRESERVING CO ADDRESS: 1/4 MI E OF HWY 3 ON HWY 70 BROKEN BOW, OK 74728 CONTACT/ PHONE: NOT REPORTED NON NPL STATUS: NF - NFRAP FEDERAL FACILITY CODE N - Not a Federal Facility OWNERSHIP TYPE CODE: OH - Other

SITE DESCRIPTION

NOT REPORTED

ACTIONS

TYPE: **DS - DISCOVERY** RESPONSIBLE ORGANIZATION: **F - EPA Fund-Financed** START DATE: **NOT REPORTED** COMPLETION DATE: **11/01/1980**



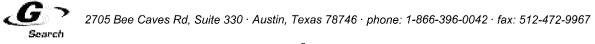
NO FURTHER REMEDIATION PLANNED (NFRAP)

TYPE: **PA - PRELIMINARY ASSESSMENT** RESPONSIBLE ORGANIZATION: **F - EPA Fund-Financed** START DATE: **12/01/1980** COMPLETION DATE: **12/01/1980**

TYPE: SI - SITE INSPECTION RESPONSIBLE ORGANIZATION: F - EPA Fund-Financed START DATE: 05/06/1986 COMPLETION DATE: 05/06/1986

TYPE: SI - SITE INSPECTION RESPONSIBLE ORGANIZATION: F - EPA Fund-Financed START DATE: NOT REPORTED COMPLETION DATE: 01/26/1999

TYPE: VS - ARCHIVE SITE RESPONSIBLE ORGANIZATION: EP - EPA In-House START DATE: NOT REPORTED COMPLETION DATE: 01/26/1999



MAPID# 1

FACILITY INFORMATION

EPA ID#: OKD007335524 NAME: THOMASON LUMBER & TIMBER CO ADDRESS: SILVEY ROAD HWY 70 EAST BROKEN BOW, OK 74728

ACTIVITY INFORMATION

BUSINESS TYPE: WOOD PRESERVATION GENERATOR TYPE: NOT A GENERATOR TSD INDICATOR: TSD TRANSPORTER INDICATOR: TRANSPORTER

COMPLIANCE, MONITORING AND ENFORCEMENTS

| EVALUATIONS | |
|-------------|---|
| DATE | TYPE |
| 11/13/1985 | OTHER EVALUATION |
| 11/13/1985 | COMPLIANCE EVALUATION INSPECTION ON-SITE |
| 04/21/1987 | COMPLIANCE EVALUATION INSPECTION ON-SITE |
| 09/27/1988 | COMPLIANCE EVALUATION INSPECTION ON-SITE |
| 08/24/1989 | COMPLIANCE EVALUATION INSPECTION ON-SITE |
| 12/18/1989 | NON-FINANCIAL RECORD REVIEW |
| 09/28/1990 | COMPLIANCE EVALUATION INSPECTION ON-SITE |
| 09/30/1991 | COMPLIANCE EVALUATION INSPECTION ON-SITE |
| 08/19/1992 | COMPLIANCE EVALUATION INSPECTION ON-SITE |
| 09/30/1993 | COMPLIANCE EVALUATION INSPECTION ON-SITE |
| 02/28/1996 | COMPLIANCE EVALUATION INSPECTION ON-SITE |
| 12/30/1996 | COMPLIANCE EVALUATION INSPECTION ON-SITE |
| 12/30/1997 | COMPLIANCE EVALUATION INSPECTION ON-SITE |
| 12/29/1998 | COMPLIANCE EVALUATION INSPECTION ON-SITE |
| 12/30/1999 | COMPLIANCE EVALUATION INSPECTION ON-SITE |
| 03/22/2000 | OTHER EVALUATION |
| 06/07/2000 | SAMPLING INSPECTION |
| 09/29/2003 | COMPLIANCE EVALUATION INSPECTION ON-SITE |
| VIOLATIONS | |
| DATE | TYPE_ |
| 11/13/1985 | TSD-CLOSURE/POST-CLOSURE REQUIREMENTS |
| 11/13/1985 | TSD-FINANCIAL RESPONSIBILITY REQUIREMENTS |
| 11/13/1985 | TSD-OTHER REQUIREMENTS (OVERSIGHT) |
| 04/21/1987 | TSD-OTHER REQUIREMENTS (OVERSIGHT) |
| 04/21/1987 | TSD-OTHER REQUIREMENTS (OVERSIGHT) |
| 09/27/1988 | TSD-OTHER REQUIREMENTS (OVERSIGHT) |
| 09/27/1988 | TSD-OTHER REQUIREMENTS (OVERSIGHT) |
| 08/19/1992 | TSD-GENERAL STANDARDS |
| 09/30/1993 | TSD-GENERAL STANDARDS |
| 09/30/1993 | TSD-GENERAL STANDARDS |
| 09/30/1993 | GENERATOR-GENERAL REQUIREMENTS |
| 09/30/1993 | GENERATOR-GENERAL REQUIREMENTS |
| 09/30/1993 | GENERATOR-GENERAL REQUIREMENTS |
| 09/30/1993 | TSD-OTHER REQUIREMENTS |
| 09/30/1993 | TSD-OTHER REQUIREMENTS |
| 09/30/1993 | TSD-OTHER REQUIREMENTS |



RESOURCE CONSERVATION AND RECOVERY INFORMATION SYSTEM (RCRIS) CORRECTIVE ACTIONS

| 09/30/1993 | TSD-OTHER REQUIREMENTS |
|--------------|--|
| 09/30/1993 | GENERATOR-GENERAL REQUIREMENTS |
| 02/28/1996 | GENERATOR-ALL REQUIREMENTS (OVERSIGHT) |
| 02/28/1996 | GENERATOR-ALL REQUIREMENTS (OVERSIGHT) |
| 02/28/1996 | GENERATOR-RECORDKEEPING REQUIREMENTS |
| 02/28/1996 | TSD-LANDFILLS REQUIREMENTS |
| 02/28/1996 | TSD-LANDFILLS REQUIREMENTS |
| 02/28/1996 | GENERATOR-ALL REQUIREMENTS (OVERSIGHT) |
| 02/28/1996 | GENERATOR-ALL REQUIREMENTS (OVERSIGHT) |
| 02/28/1996 | GENERATOR-ALL REQUIREMENTS (OVERSIGHT) |
| 02/28/1996 | TSD-GOUNDWATER MONITORING REQUIREMENTS |
| 12/30/1996 | TSD-CLOSURE/POST-CLOSURE REQUIREMENTS |
| 12/30/1996 | GENERATOR-GENERAL REQUIREMENTS |
| 12/30/1997 | GENERATOR-ALL REQUIREMENTS (OVERSIGHT) |
| 12/30/1997 | GENERATOR-ALL REQUIREMENTS (OVERSIGHT) |
| 12/30/1997 | GENERATOR-ALL REQUIREMENTS (OVERSIGHT) |
| 12/31/1997 | GENERATOR-ALL REQUIREMENTS (OVERSIGHT) |
| 12/30/1999 | TSD-GENERAL STANDARDS |
| 12/30/1999 | GENERATOR-PRE-TRANSPORT REQUIREMENTS |
| 06/07/2000 | TSD-GENERAL STANDARDS |
| 09/29/2003 | GENERATOR-ALL REQUIREMENTS (OVERSIGHT) |
| ENFORCEMENTS | |

ENFORCEMENTS

| DATE | <u>TYPE</u> |
|------------|----------------------------------|
| 02/24/1986 | INITIAL 3008(A) COMPLIANCE ORDER |
| 12/31/1986 | FINAL 3008(A) COMPLIANCE ORDER |
| 07/07/1987 | WRITTEN INFORMAL |
| 10/27/1988 | WRITTEN INFORMAL |
| 02/22/1989 | FINAL 3008(A) COMPLIANCE ORDER |
| 10/20/1992 | WRITTEN INFORMAL |
| 10/18/1993 | WRITTEN INFORMAL |
| 04/05/1996 | WRITTEN INFORMAL |
| 02/14/1997 | WRITTEN INFORMAL |
| 02/10/1998 | WRITTEN INFORMAL |
| 02/10/2000 | WRITTEN INFORMAL |
| 09/04/2000 | WRITTEN INFORMAL |
| 09/29/2003 | WRITTEN INFORMAL |

CORRECTIVE ACTIONS

EVENTS

<u>TYPE</u>



RESOURCE CONSERVATION AND RECOVERY INFORMATION SYSTEM (RCRIS) CORRECTIVE ACTIONS

09/16/1988 RFA COMPLETED

02/24/1992 CA PRIORITIZATION-MEDIUM CA PRIORITY

09/09/1997 RFI IMPOSITION

03/03/1999 RFI WORKPLAN APPROVED

MAPID# 3 Distance from Property: 0.01 mi. W

FACILITY INFORMATION

EPA ID#: OKD053128492 NAME: HUFFMAN WOOD PRESERVING CO INC ADDRESS: HWY 70 E BROKEN BOW, OK 74728

ACTIVITY INFORMATION

BUSINESS TYPE: WOOD PRESERVATION GENERATOR TYPE: NOT A GENERATOR TSD INDICATOR: TSD TRANSPORTER INDICATOR: NOT A TRANSPORTER

COMPLIANCE, MONITORING AND ENFORCEMENTS

| EVALUATIONS | |
|-------------|---|
| DATE | TYPE |
| 01/10/1987 | NON-FINANCIAL RECORD REVIEW |
| 03/21/1988 | COMPLIANCE EVALUATION INSPECTION ON-SITE |
| 10/17/1988 | NON-FINANCIAL RECORD REVIEW |
| 11/14/1988 | FINANCIAL RECORD REVIEW |
| 03/28/1989 | COMPLIANCE EVALUATION INSPECTION ON-SITE |
| 05/22/1989 | FINANCIAL RECORD REVIEW |
| 02/13/1990 | COMPLIANCE EVALUATION INSPECTION ON-SITE |
| 12/06/1990 | COMPLIANCE EVALUATION INSPECTION ON-SITE |
| 11/02/1993 | COMPLIANCE EVALUATION INSPECTION ON-SITE |
| 02/28/1996 | COMPLIANCE EVALUATION INSPECTION ON-SITE |
| VIOLATIONS | |
| DATE | <u>TYPE</u> |
| 01/10/1987 | TSD-CLOSURE/POST-CLOSURE REQUIREMENTS |
| 11/14/1988 | TSD-FINANCIAL RESPONSIBILITY REQUIREMENTS |

- 05/22/1989 TSD-FINANCIAL RESPONSIBILITY REQUIREMENTS
- 11/02/1993 TSD-GENERAL STANDARDS 11/02/1993 TSD-GENERAL STANDARDS
- 02/28/1996 GENERATOR-RECORDKEEPING REQUIREMENTS 02/28/1996 TSD-GENERAL STANDARDS
- 02/28/1996 TSD-GENERAL STANDARDS
- 02/28/1996 TSD-GENERAL STANDARDS
- 02/28/1996 TSD-GENERAL STANDARDS
- 02/28/1996 TSD-CLOSURE/POST-CLOSURE REQUIREMENTS
- 02/28/1996 TSD-GOUNDWATER MONITORING REQUIREMENTS
- 02/28/1996 TSD-GOUNDWATER MONITORING REQUIREMENTS

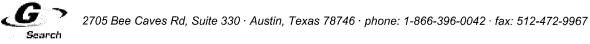


RESOURCE CONSERVATION AND RECOVERY INFORMATION SYSTEM (RCRIS) CORRECTIVE ACTIONS

ENFORCEMENTS

| | DATE | <u>TYPE</u> |
|------------|-----------------------|----------------------------------|
| | 01/13/1987 | WRITTEN INFORMAL |
| | 05/21/1987 | INITIAL 3008(A) COMPLIANCE ORDER |
| | 11/29/1988 | WRITTEN INFORMAL |
| | 02/05/1991 | FINAL 3008(A) COMPLIANCE ORDER |
| | 12/20/1993 | WRITTEN INFORMAL |
| | 03/29/1996 | WRITTEN INFORMAL |
| <u>COR</u> | RECTIVE ACTION | <u>S</u> |
| | <u>EVENTS</u> | |
| | DATE | <u>TYPE</u> |
| | 08/12/1987 | RFA COMPLETED |
| | | |

02/24/1992CA PRIORITIZATION-LOW CA PRIORITY09/28/1992CA PRIORITIZATION-HIGH CA PRIORITY03/11/1993STABILIZATION MEASURES EVALUATION-FACILITY IS AMENABLE TO STABILIZATION01/01/1998REFERRED TO A NON-RCRA AUTHORITY-OTHER



MAPID# 1

FACILITY INFORMATION

EPA ID#: OKR000018044 NAME: L D MCFARLAND CO ADDRESS: SILVEY ROAD N SIDE OF PROPERTY HWY 70 BROKEN BOW, OK 74728

ACTIVITY INFORMATION

BUSINESS TYPE: NOT REPORTED GENERATOR TYPE: LARGE QUANTITY GENERATOR TSD INDICATOR: NOT A TSD TRANSPORTER INDICATOR: NOT A TRANSPORTER

COMPLIANCE, MONITORING AND ENFORCEMENTS

| E٧ | 'AL | UA | TIC |)NS | |
|----|-----|----|-----|-----|--|
| | | | | | |

| LIALOAHONO | |
|---------------------|--|
| DATE | <u>TYPE</u> |
| 03/27/2002 | COMPLIANCE EVALUATION INSPECTION ON-SITE |
| VIOLATIONS | |
| DATE | <u>TYPE</u> |
| 03/27/2002 | TSD-GENERAL STANDARDS |
| 03/27/2002 | TSD-GENERAL STANDARDS |
| ENFORCEMENTS | |
| DATE | <u>TYPE</u> |

<u>DATE</u> 07/30/2002

WRITTEN INFORMAL

MAPID# 2

Distance from Property: 0.01 mi. W

Distance from Property: 0.03 mi. SW

FACILITY INFORMATION

EPA ID#: OKD981900699 NAME: JIMMY TUCKER TRUCKING INC. ADDRESS: .25M E OF TOWN ON HWY 70 E BROKEN BOW, OK 74728

ACTIVITY INFORMATION

BUSINESS TYPE: NOT REPORTED GENERATOR TYPE: SMALL QUANTITY GENERATOR TSD INDICATOR: NOT A TSD TRANSPORTER INDICATOR: NOT A TRANSPORTER VIOLATIONS: NO VIOLATIONS

MAPID# 10

FACILITY INFORMATION

EPA ID#: OKD987085321 NAME: THOMAS MACHINE & MOTOR SUPPLY ADDRESS: HWY 70 E 6 M S SIDE RD BROKEN BOW, OK 74728

ACTIVITY INFORMATION

BUSINESS TYPE: NOT REPORTED GENERATOR TYPE: NOT A GENERATOR TSD INDICATOR: NOT A TSD TRANSPORTER INDICATOR: NOT A TRANSPORTER VIOLATIONS: NO VIOLATIONS



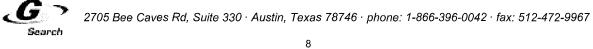
EMERGENCY RESPONSE NOTIFICATION SYSTEM (ERNS)

MAPID# 13

Distance from Property: 0.22 mi. N

INCIDENT INFORMATION

ID#: 95292336 DISCHARGE DATE: 05/20/95 DISCHARGE SOURCE: /, DISCHARGE LOCATION: 204 EAST THIRD STREET **BROKEN BOW, OK** MATERIAL RELEASED/AMOUNT: NATURAL GAS / 0 NONE AFFECTED WATERWAY:



LEAKING UNDERGROUND STORAGE TANKS (LUST)

MAPID# 3

Distance from Property: 0.01 mi. NW

FACILITY INFORMATION

FACILITY ID#: 4510567 NAME: STAFFORD GRO ADDRESS: 210 E CRAIG BROKEN BOW, OK 74728-4144 CASE #:: 064-ZG DATE REPORTED: 5/30/1986 INVESTIGATOR: JOE THACKER CASE STATUS: CLOSED 08-92

OWNER INFORMATION NAME: MRS OKEMAH BROADIE

MAPID# 9

Distance from Property: 0.03 mi. NW

FACILITY INFORMATION

FACILITY ID#: 4500121 NAME: BROKEN BOW SHORT STOP ADDRESS: 21 N PARK BROKEN BOW, OK 74728-3959 CASE #:: 064-1389 DATE REPORTED: 3/28/1995 INVESTIGATOR: JOE THACKER CASE STATUS: ACTIVE

MAPID# 14

Distance from Property: 0.49 mi. N

FACILITY INFORMATION

FACILITY ID#: 4512044 NAME: BURKES CONVENIENCE STORE ADDRESS: 702 N. PARK DRIVE BROKEN BOW, OK 74728-2144 CASE #:: 064-1803 DATE REPORTED: 10/21/1996 INVESTIGATOR: JOE THACKER CASE STATUS: CLOSED 3-18-97 WAS 6E-1018

OWNER INFORMATION

NAME: POTEAU PETROLEUM PRODUCTS, INC

OWNER INFORMATION

NAME: RONNIE BURKES



MAPID# 1

FACILITY INFORMATION

FACILITY ID#: 4510445 NAME: FFP #526 ADDRESS: 605 MARTIN LUTHER KING DR HWY 70 E BROKEN BOW, OK

OF TANKS: 2

MAPID# 1

FACILITY INFORMATION

FACILITY ID#: 4502995 NAME: THOMASON LUMBER & TIMBER CO ADDRESS: HWY 70 EAST BROKEN BOW, OK

OF TANKS: 1

MAPID# 2 Distance from Property: 0.01 mi. W

FACILITY INFORMATION

FACILITY ID#: 4503093 NAME: JIMMIE TUCKER TRUCKING, INC. ADDRESS: HWY 70 EAST P.O. BOX 428 BROKEN BOW, OK

OF TANKS: 2

MAPID# 3 Distance from Property: 0.01 mi. NW

FACILITY INFORMATION FACILITY ID#: 4513261 NAME: LARRY'S GARAGE ADDRESS: 220 MARTIN LUTHER KING BLVD BROKEN BOW, OK

OF TANKS: 4

MAPID# 3

Distance from Property: 0.02 mi. NW

FACILITY INFORMATION

FACILITY ID#: 4504517 NAME: LEWIS TOTAL ADDRESS: 200 E. CRAIG RD. BROKEN BOW, OK

OF TANKS: 6

OWNER INFORMATION

NAME: FFP OPERATING PARTNERS, L. P. ADDRESS: 2801 GLENDA AVE - ATTN: PENNY MAYNO FORT WORTH, TX 76117

OWNER INFORMATION

NAME: THOMASON LUMBER & TIMBER CO ADDRESS: DRAWER 278 BROKEN BOW, OK 74728

OWNER INFORMATION

NAME: JIMMIE TUCKER TRUCKING, INC. ADDRESS: HWY 70 EAST PO BOX 428 BROKEN BOW, OK 74728

OWNER INFORMATION

NAME: AMERICAN STATE BANK ADDRESS: P.O. BOX 280 BROKEN BOW, OK 74728

OWNER INFORMATION

NAME: YOUNG OIL CO ADDRESS: 1010 S CENTRAL IDABEL, OK 74745



| UNDERGROUND STORAGE TANKS (UST) | | | | |
|--|-------------------------------------|--|--|--|
| MAPID# 4 Distance from Property: 0.01 mi. W | | | | |
| FACILITY INFORMATION | OWNER INFORMATION | | | |
| FACILITY ID#: 4511997 | | | | |
| NAME: K&KCOUNTRY STORE | ADDRESS: PO BOX 10 - HWY 70 | | | |
| ADDRESS: HWY 70 9 MI E OF BROKEN BOW | EAGLETOWN, OK 74734 | | | |
| EAGLETOWN, OK | | | | |
| # OF TANKS: 4 | | | | |
| MAPID# 5 Distance from Property: 0.02 mi. SW | | | | |
| FACILITY INFORMATION | OWNER INFORMATION | | | |
| FACILITY ID#: 4508878 | NAME: BINGER OIL COMPANY INC | | | |
| NAME: BINGER OIL CO, INC | ADDRESS: PO BX 98 | | | |
| ADDRESS: 215 W CRAIG RD | BROKEN BOW, OK 74728 | | | |
| BROKEN BOW, OK # OF TANKS: 1 | | | | |
| | | | | |
| MAPID# 5 Distance from Property: 0.02 mi. SW | | | | |
| FACILITY INFORMATION | OWNER INFORMATION | | | |
| FACILITY ID#: 4508881 | NAME: BINGER OIL COMPANY INC | | | |
| NAME: TOMMY'S FOUR WAY CONOCO | ADDRESS: PO BX 98 | | | |
| ADDRESS: 217 WEST CRAIG ROAD | BROKEN BOW, OK 74728 | | | |
| BROKEN BOW, OK # OF TANKS: 3 | | | | |
| MAPID# 6 Distance from Property: 0.02 mi. NW | | | | |
| FACILITY INFORMATION | OWNER INFORMATION | | | |
| FACILITY ID#: 4508441 | NAME: TEXAS OKLAHOMA AND EASTERN RR | | | |
| NAME: TEXAS, OKLAHOMA AND EASTERN R.R | ADDRESS: 412 E LOCKESBURG | | | |
| ADDRESS: 102 EAST CRAIG ROAD | DE QUEEN, AR 71832 | | | |
| BROKEN BOW, OK | | | | |
| # OF TANKS: 2 | | | | |
| MAPID# 6 Distance from Property: 0.02 mi. SW | | | | |
| FACILITY INFORMATION | OWNER INFORMATION | | | |
| FACILITY ID#: 4512080 | NAME: TOMMY D RUDISILL | | | |
| NAME: TOMMY D. RUDISILL | ADDRESS: 101 E CRAIG | | | |
| ADDRESS: 101 E CRAIG | BROKEN BOW, OK 74728 | | | |
| BROKEN BOW, OK | | | | |
| # OF TANKS: 2 | | | | |



| UNDERGROUND STORAGE TANKS (UST) | | | | |
|---|---|--|--|--|
| MAPID# 7 Distance from Property: 0.02 mi. SW | | | | |
| FACILITY INFORMATION | OWNER INFORMATION | | | |
| FACILITY ID#: 4513492 | NAME: AUBREY DICKERSON | | | |
| NAME: TRIPLE M SUPPLY | ADDRESS: RT 1, BX 849 | | | |
| ADDRESS: 2 1/2 M E OF BROKEN BOW ON HWY 7 | BROKEN BOW, OK 74728 | | | |
| BROKEN BOW, OK | | | | |
| # OF TANKS: 3 | | | | |
| MAPID# 8 Distance from Property: 0.02 mi. SW | | | | |
| FACILITY INFORMATION | OWNER INFORMATION | | | |
| FACILITY ID#: 4504498 | NAME: EZ MART STORES INC | | | |
| NAME: EZ MART STORE#95 | ADDRESS: PO BOX 1426 - 602 FALVEY ATTEN: DAVID | | | |
| ADDRESS: 305 CRAIG RD. | MCKAMIE - ENV DIR | | | |
| BROKEN BOW, OK # OF TANKS: 2 | TEXARKANA, TX 75504 | | | |
| MAPID# 9 Distance from Property: 0.03 mi. NW FACILITY INFORMATION FACILITY ID#: 4508880 | OWNER INFORMATION NAME: BINGER OIL COMPANY INC | | | |
| NAME: B B TRUCK STOP | ADDRESS: PO BX 98 | | | |
| ADDRESS: 5 MI N OF BROKEN BOW ON US 259 | BROKEN BOW, OK 74728 | | | |
| BROKEN BOW, OK # OF TANKS: 3 | | | | |
| MAPID# 9 Distance from Property: 0.03 mi. NW | | | | |
| FACILITY INFORMATION | OWNER INFORMATION | | | |
| FACILITY ID#: 4500121 | NAME: POTEAU PETROLEUM PRODUCTS, INC | | | |
| NAME: BROKEN BOW SHORT STOP | ADDRESS: BOX 590 1302 N BROADWAY | | | |
| ADDRESS: 21 N PARK | POTEAU, OK 74953 | | | |
| BROKEN BOW, OK # OF TANKS: 4 | | | | |
| MAPID# 10 Distance from Property: 0.03 mi. SW | | | | |
| FACILITY INFORMATION | OWNER INFORMATION | | | |
| | | | | |

FACILITY ID#: 4501109 NAME: THOMAS SERVICE STATION ADDRESS: 6 MI E HWY 70 BROKEN BOW, OK

OF TANKS: 3

NAME: JANICE FAYE THOMAS ADDRESS: 2803 N BROADWAY POTEAU, OK 74953



MAPID# 11 Distance from Property: 0.09 mi. NW

FACILITY INFORMATION

FACILITY ID#: 4504485 NAME: EZ MART STORE#3 ADDRESS: 101 N PARK DR BROKEN BOW, OK

OF TANKS: 2

OWNER INFORMATION

NAME: EZ MART STORES INC ADDRESS: PO BOX 1426 - 602 FALVEY ATTEN: DAVID MCKAMIE - ENV DIR TEXARKANA, TX 75504

MAPID# 12 Distance from Property: 0.22 mi. N

FACILITY INFORMATION

FACILITY ID#: 4508752 NAME: BROKEN BOW OFFICE & OPER CTR ADDRESS: 110 E 3RD BROKEN BOW, OK

OF TANKS: 1

OWNER INFORMATION

NAME: PUBLIC SERVICE CO OF OKLAHOMA ADDRESS: 212 E 6TH ST TULSA, OK 74102



GeoSearch Environmental Data Services

REPORT SUMMARY OF UNLOCATABLE SITES

The list below identifies sites that are found to be unlocatable due to vague or incomplete location information. Sites on this list may or may not be located within the area searched for this report.

| DATABASE TYPE | SITE ID# | SITE NAME | ADDRESS | CITY | ZIP CODE |
|------------------|--------------|---------------------------------|--|-------------------|------------|
| CERCLIS | OKD987096211 | BAILEY -MULKEY POST COMPANY | ON US 70, ABOUT 5MI.EAST OF JUNCTIO | BROKEN BOW | 74728 |
| RCRISG | OKD007335516 | WEYERHAUSER CO | RTE 1 BOX 516 | BROKEN BOW | 74728 |
| LUST | 4501682 | BIG FRANK'S SPORTS CENTER | HWY 259 NORTH | BROKEN BOW | |
| LUST | 4508936 | PIPER'S LITTLE SUPER MARKET | N PARK DRIVE | BROKEN BOW | |
| LUST | 4509931 | BROKEN BOW TRUCK STOP | E CRAIG RD | BROKEN BOW | |
| LUST | 4510251 | OKLA DEPT OF AG./FORESTRY DIV | PO BOX 40 | BROKEN BOW | 74728-0040 |
| UST | 4500245 | LAKE PINE RETREAT (J. REINHART) | RT. 4, BOX 36 | BROKEN BOW | 74728 |
| UST | 4501663 | DARYL THOMASON TRUCKING, INC. | HWY 3 & 7 WEST | BROKEN BOW | 74728 |
| UST | 4501682 | BIG FRANK'S | HWY 259 NORTH | BROKEN BOW | 74728 |
| UST | 4502003 | GLOVER ELEMENTARY SCHOOL | RT. 3, BOX 385 | BROKEN BOW | 74728 |
| UST | 4502412 | WEYERHAEUSER COMPANY | RT 1 BOX 618 | BROKEN BOW | 74728 |
| UST | 4502457 | WEYERHAEUSER | RT 4 BOX 34-2 | BROKEN BOW | 74728 |
| UST | 4503787 | WEYERHAEUSER - DON DALE - AREA | STAR ROUTE BOX 520 | EAGLETOWN | 74734 |
| UST | 4504306 | HOLLY CREEK SCHOOL | RT 2 BOX 260 | BROKEN BOW | 74728 |
| UST | 4504516 | BROKEN BOW SELF SERVE #17 | HWY 259 \$ | BROKEN BOW | 74728 |
| UST | 4504519 | D-W BAIT #005 | HIWAY 259 | BROKEN BOW | 74728 |
| UST | 4504522 | CLARK O. STOP | HIWAY 70 | EAGLETOWN | 74734 |
| UST | 4507616 | BROKEN BOW LAKE | US HWY 259A | BROKEN BOW | 74728 |
| UST | 4508886 | CITY OF BROKEN BOW | STR DEPT | BROKEN BOW | 74728 |
| UST | 4508930 | EAGLECASH GROCERY | HWY 70 | EAGLETOWN | 74734 |
| UST | 4508935 | MT HERMAN GROC | HWY 70 | BROKEN BOW | 74728 |
| UST | 4508936 | PIPER'S LITTLE SUPER MARKET | N PARK DRIVE | BROKEN BOW | 74728 |
| UST | 4509764 | MOUNTAINEER CABINS | HWY 259 N | BROKEN BOW | 74728 |
| UST | 4509874 | EAGLETOWN SCHOOL | ADDRESS UNKNOWN | EAGLETOWN | 74734 |
| UST | 4509931 | BROKEN BOW TRUCK STOP | E CRAIG RD | BROKEN BOW | 74728 |
| UST | 4510251 | OKLA DEPT OF AG./FORESTRY DIV | PO BOX 40 | BROKEN BOW | 74728 |
| UST | 4510252 | OKLA DEPT OF AG./FORESTY DIV | RT BATTIEST, BOX 515 | BROKEN BOW | 74728 |
| UST | 4510567 | STAFFORD GRO | RT 3 BOX 350 | BROKEN BOW | 74728 |
| UST | 4510568 | STATELINE GRO. | STAR RT, BOX 360 | EAGLETOWN | 74734 |
| UST | 4510571 | C & A GROCERY | BOX 539 | EAGLETOWN | 74734 |
| UST | 4510572 | LAKE SIDE GRO. | ADDRESS UNKNOWN | BROKEN BOW | 74728 |
| UST | 4511598 | EAGLETOWN HARDWARE | ADDRESS UNKNOWN | EAGLETOWN | 74734 |
| UST | 4511870 | JOT UM DOWN | PICKENS ROUTE BOX 735 | BROKEN BOW | 74728 |
| UST | 4512535 | LESPERANCE DIAMOND SHAMROCK | HWY 70 EAST | BROKEN BOW | 74728 |
| | | | | | |

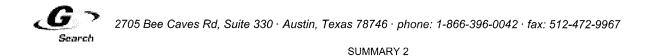




REPORT SUMMARY OF UNLOCATABLE SITES

The list below identifies sites that are found to be unlocatable due to vague or incomplete location information. Sites on this list may or may not be located within the area searched for this report.

| DATABASE | SITE | SITE | | | |
|----------|---------|------------------|----------|-----------|----------|
| TYPE | ID# | NAME | ADDRESS | CITY | ZIP CODE |
| UST | 4513165 | EAGLETOWN SCHOOL | PO BX 38 | EAGLETOWN | 74734 |



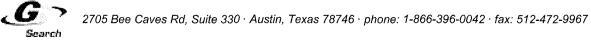
RESOURCE CONSERVATION AND RECOVERY INFORMATION SYSTEM (RCRIS) GENERATOR/HANDLER

FACILITY INFORMATION

EPA ID#: OKD007335516 NAME: WEYERHAUSER CO ADDRESS: RTE 1 BOX 516 BROKEN BOW, OK 74728

ACTIVITY INFORMATION

BUSINESS TYPE: NOT REPORTED GENERATOR TYPE: NOT A GENERATOR TSD INDICATOR: NOT A TSD TRANSPORTER INDICATOR: NOT A TRANSPORTER VIOLATIONS: NO VIOLATIONS



LEAKING UNDERGROUND STORAGE TANKS (LUST)

FACILITY INFORMATION

FACILITY ID#: 4501682 NAME: BIG FRANK'S SPORTS CENTER ADDRESS: HWY 259 NORTH BROKEN BOW, OK CASE #:: 064-1110 DATE REPORTED: 5/31/1994 INVESTIGATOR: JOE THACKER CASE STATUS: ACTIVE

OWNER INFORMATION

OWNER INFORMATION

NAME: COPELAND OIL CO

FACILITY INFORMATION

FACILITY ID#: 4508936 NAME: PIPER'S LITTLE SUPER MARKET ADDRESS: N PARK DRIVE BROKEN BOW, OK CASE #:: 6E-775 DATE REPORTED: 7/7/1994 INVESTIGATOR: JOE THACKER CASE STATUS: CLOSED 08-94

FACILITY INFORMATION

FACILITY ID#: 4509931 NAME: BROKEN BOW TRUCK STOP ADDRESS: E CRAIG RD BROKEN BOW, OK CASE #:: 064-1338 DATE REPORTED: 2/15/1995 INVESTIGATOR: JOE THACKER CASE STATUS: ACTIVE

FACILITY INFORMATION

FACILITY ID#: 4510251 NAME: OKLA DEPT OF AG./FORESTRY DIV ADDRESS: PO BOX 40 BROKEN BOW, OK 74728-0040 CASE #:: 6E-251 DATE REPORTED: 10/30/1992 INVESTIGATOR: JOE THACKER CASE STATUS: CLOSED 01-93

OWNER INFORMATION

NAME: HARRY HOUSTON OIL CO INC

OWNER INFORMATION

NAME: OKLA DEPT OF AG/FORESTRY DIV



FACILITY INFORMATION

FACILITY ID#: 4510568 NAME: STATELINE GRO. ADDRESS: STAR RT, BOX 360 EAGLETOWN, OK # OF TANKS: 2

FACILITY INFORMATION

FACILITY ID#: 4510571 NAME: C & A GROCERY ADDRESS: BOX 539 EAGLETOWN, OK # OF TANKS: 2

FACILITY INFORMATION

FACILITY ID#: 4510572

ADDRESS:

OF TANKS: 2

NAME: LAKE SIDE GRO.

OWNER INFORMATION

NAME: BERRY ENERGY ADDRESS: 220 W. CRAIG RD **BROKEN BOW, OK 74728**

OWNER INFORMATION

NAME: BERRY ENERGY ADDRESS: 220 W. CRAIG RD **BROKEN BOW, OK 74728**

OWNER INFORMATION

NAME: BERRY ENERGY ADDRESS: 220 W. CRAIG RD **BROKEN BOW, OK 74728**

FACILITY INFORMATION

FACILITY ID#: 4508886 NAME: CITY OF BROKEN BOW ADDRESS: STR DEPT 3RD & BOCK **BROKEN BOW, OK** # OF TANKS: 1

ADDRESS UNKNOWN

BROKEN BOW, OK

FACILITY INFORMATION

FACILITY ID#: 4504306 NAME: HOLLY CREEK SCHOOL ADDRESS: RT 2 BOX 260 **BROKEN BOW, OK** # OF TANKS: 1

FACILITY INFORMATION

FACILITY ID#: 4508935 NAME: MT HERMAN GROC ADDRESS: HWY 70 **BROKEN BOW, OK**

OF TANKS: 3

OWNER INFORMATION

OWNER INFORMATION

ADDRESS: MAIN STREET

NAME: BROKEN BOW, CITY OF

NAME: COPELAND OIL CO ADDRESS: P O BOX 659, 259 JUMPER BYPASS **IDABEL, OK 74745**

BROKEN BOW, OK 74728

OWNER INFORMATION

NAME: COPELAND OIL CO ADDRESS: P O BOX 659, 259 JUMPER BYPASS IDABEL, OK 74745



FACILITY INFORMATION

FACILITY ID#: 4508936 NAME: PIPER'S LITTLE SUPER MARKET ADDRESS: N PARK DRIVE BROKEN BOW, OK # OF TANKS: 3

FACILITY INFORMATION

FACILITY ID#: 4501663 NAME: DARYL THOMASON TRUCKING, INC. ADDRESS: HWY 3 & 7 WEST BROKEN BOW, OK

OF TANKS: 1

FACILITY INFORMATION

FACILITY ID#: 4507616 NAME: BROKEN BOW LAKE ADDRESS: US HWY 259A BROKEN BOW, OK

OF TANKS: 1

FACILITY INFORMATION

FACILITY ID#: 4513165 NAME: EAGLETOWN SCHOOL ADDRESS: PO BX 38 EAGLETOWN, OK # OF TANKS: 1

FACILITY INFORMATION

FACILITY ID#: 4511870 NAME: JOT UM DOWN ADDRESS: PICKENS ROUTE BOX 735 BROKEN BOW, OK # OF TANKS: 4

FACILITY INFORMATION

FACILITY ID#: 4508930 NAME: EAGLECASH GROCERY ADDRESS: HWY 70 EAGLETOWN, OK

OF TANKS: 7

OWNER INFORMATION

NAME: COPELAND OIL CO ADDRESS: P O BOX 659, 259 JUMPER BYPASS IDABEL, OK 74745

OWNER INFORMATION

NAME: DARYL THOMASON TRUCKING, INC. ADDRESS: PO BOX 219 BROKEN BOW, OK 74728

OWNER INFORMATION

NAME: DEPT OF THE ARMY-TULSA DIST ENG ADDRESS: ATTN; CESWT-OD-RR (JIM HARRIS) BOX PO BOX 61 TULSA, OK 74121

OWNER INFORMATION

NAME: EAGLETOWN SCHOOL ADDRESS: PO BX 38 EAGLETOWN, OK 74734

OWNER INFORMATION

NAME: ELENE SCARBERRY ADDRESS: HC 72 BOX 735 BROKEN BOW, OK 74728

OWNER INFORMATION

NAME: FUEL MANAGERS, INC ADDRESS: 10711 E 11TH, STE 3 TULSA, OK 74128



FACILITY INFORMATION

FACILITY ID#: 4502003 NAME: GLOVER ELEMENTARY SCHOOL ADDRESS: RT. 3, BOX 385 BROKEN BOW, OK # OF TANKS: 1

FACILITY INFORMATION

FACILITY ID#: 4501682 NAME: BIG FRANK'S ADDRESS: HWY 259 NORTH RT 4 BOX 82 BROKEN BOW, OK

OF TANKS: 3

FACILITY INFORMATION

FACILITY ID#: 4509874 NAME: EAGLETOWN SCHOOL ADDRESS: ADDRESS UNKNOWN EAGLETOWN, OK

OF TANKS: 1

FACILITY INFORMATION

FACILITY ID#: 4509931 NAME: BROKEN BOW TRUCK STOP ADDRESS: E CRAIG RD BROKEN BOW, OK # OF TANKS: 4

FACILITY INFORMATION

FACILITY ID#: 4511598 NAME: EAGLETOWN HARDWARE ADDRESS: ADDRESS UNKNOWN EAGLETOWN, OK

OF TANKS: 3

FACILITY INFORMATION

FACILITY ID#: 4500245 NAME: LAKE PINE RETREAT (J. REINHART) ADDRESS: RT. 4, BOX 36 BROKEN BOW, OK

OF TANKS: 2

OWNER INFORMATION

NAME: GLOVER ELEMENTARY SCHOOL ADDRESS: RT. 3, BOX 385 BROKEN BOW, OK 74728

OWNER INFORMATION

NAME: GWEN PARKER ADDRESS: 5250 SOUTH RAINBOW BLVD # 1061 LAS VEGAS, NV 89118

OWNER INFORMATION

NAME: HARRY HOUSTON OIL CO INC ADDRESS: PO BOX 1257 3511 N TEXAS IDABEL, OK 74745

OWNER INFORMATION

NAME: HARRY HOUSTON OIL CO INC ADDRESS: PO BOX 1257 3511 N TEXAS IDABEL, OK 74745

OWNER INFORMATION

NAME: HARRY HOUSTON OIL CO INC ADDRESS: PO BOX 1257 3511 N TEXAS IDABEL, OK 74745

OWNER INFORMATION

NAME: LAKE PINE RETREAT (J. REINHART) ADDRESS: RT 4 BOX 36 BROKEN BOW, OK 74728



FACILITY INFORMATION

FACILITY ID#: 4509764 NAME: MOUNTAINEER CABINS ADDRESS: HWY 259 N BROKEN BOW, OK # OF TANKS: 3

FACILITY INFORMATION

FACILITY ID#: 4512535 NAME: LESPERANCE DIAMOND SHAMROCK ADDRESS: HWY 70 EAST **BROKEN BOW, OK** # OF TANKS: 3

FACILITY INFORMATION

FACILITY ID#: 4510567 NAME: STAFFORD GRO ADDRESS: RT 3 BOX 350 **BROKEN BOW, OK**

OF TANKS: 1

FACILITY INFORMATION

FACILITY ID#: 4510251 NAME: OKLA DEPT OF AG./FORESTRY DIV ADDRESS: PO BOX 40 **BROKEN BOW, OK** # OF TANKS: 2

FACILITY INFORMATION

FACILITY ID#: 4510252 NAME: OKLA DEPT OF AG./FORESTY DIV ADDRESS: RT BATTIEST, BOX 515 **BROKEN BOW, OK**

OF TANKS: 1

FACILITY INFORMATION

FACILITY ID#: 4502457 NAME: WEYERHAEUSER ADDRESS: RT 4 BOX 34-2 **BROKEN BOW, OK** # OF TANKS: 1

OWNER INFORMATION

NAME: LOVEDAY INC ADDRESS: P O BOX 508, IDABEL, OK 74745

OWNER INFORMATION

NAME: LOVEDAY INC ADDRESS: P O BOX 508. IDABEL, OK 74745

OWNER INFORMATION

NAME: MRS OKEMAH BROADIE ADDRESS: RT 3 BOX 350 **BROKEN BOW, OK 74728**

OWNER INFORMATION

NAME: OKLA DEPT OF AG/FORESTRY DIV ADDRESS: 2800 N LINCOLN BLVD **OKLAHOMA CITY, OK 73105**

OWNER INFORMATION

NAME: OKLA DEPT OF AG/FORESTRY DIV ADDRESS: 2800 N LINCOLN BLVD **OKLAHOMA CITY, OK 73105**

OWNER INFORMATION

NAME: WEYERHAEUSER ADDRESS: RT 4 BOX 34-2 **BROKEN BOW, OK 74728**



FACILITY INFORMATION

FACILITY ID#: 4502412 NAME: WEYERHAEUSER COMPANY ADDRESS: RT 1 BOX 618 BROKEN BOW, OK # OF TANKS: 3

FACILITY INFORMATION

FACILITY ID#: 4503787 NAME: WEYERHAEUSER - DON DALE - AREA ADDRESS: STAR ROUTE BOX 520 EAGLETOWN, OK

OF TANKS: 1

FACILITY INFORMATION

FACILITY ID#: 4504516 NAME: BROKEN BOW SELF SERVE #17 ADDRESS: HWY 259 S BROKEN BOW, OK

OF TANKS: 2

FACILITY INFORMATION

FACILITY ID#: 4504519 NAME: D-W BAIT #005 ADDRESS: HIWAY 259 BROKEN BOW, OK

OF TANKS: 4

FACILITY INFORMATION

FACILITY ID#: 4504522 NAME: CLARK O. STOP ADDRESS: HIWAY 70 EAGLETOWN, OK # OF TANKS: 3

OWNER INFORMATION

NAME: WEYERHAEUSER CO ADDRESS: RT 1 BOX 618 BROKEN BOW, OK 74728

OWNER INFORMATION

NAME: WEYERHAEUSER DON DALE AREA MGR ADDRESS: STAR RTE BOX 520 EAGLETOWN, OK 74734

OWNER INFORMATION

NAME: YOUNG OIL CO ADDRESS: 1010 S CENTRAL IDABEL, OK 74745

OWNER INFORMATION

NAME: YOUNG OIL CO ADDRESS: 1010 S CENTRAL IDABEL, OK 74745

OWNER INFORMATION

NAME: YOUNG OIL CO ADDRESS: 1010 S CENTRAL IDABEL, OK 74745

G Search

COMPREHENSIVE ENVIRONMENTAL RESPONSE AND LIABILITY INFORMATION SYSTEM (CERCLIS)

SITE INFORMATION

EPA ID#: OKD987096211 NAME: BAILEY -MULKEY POST COMPANY ADDRESS: ON US 70, ABOUT 5MI.EAST OF JUNCTION 70 BROKEN BOW, OK 74728 CONTACT/ PHONE: NOT REPORTED NON NPL STATUS: NF - NFRAP FEDERAL FACILITY CODE N - Not a Federal Facility OWNERSHIP TYPE CODE: PR - Private

SITE DESCRIPTION

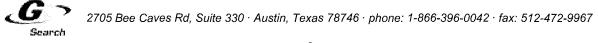
THE SITE IS A FORMER WOOD TREATMENT FACILITY AND IS CURRENTLY USED AS A LUMBERYARD NAMED 'BAILEY LUMBER COMPANY'.

ACTIONS

TYPE: **DS - DISCOVERY** RESPONSIBLE ORGANIZATION: **F - EPA Fund-Financed** START DATE: **NOT REPORTED** COMPLETION DATE: **08/20/1992**

TYPE: **PA - PRELIMINARY ASSESSMENT** RESPONSIBLE ORGANIZATION: **S - State, Fund Financed** START DATE: **NOT REPORTED** COMPLETION DATE: **06/04/1993**

TYPE: SI - SITE INSPECTION RESPONSIBLE ORGANIZATION: F - EPA Fund-Financed START DATE: 06/19/1996 COMPLETION DATE: 01/07/2000



ENVIRONMENTAL RECORDS DEFINITIONS - FEDERAL

| CERCLIS | Comprehensive Environmental Response, Compensation & | (3/2004) | ASTM |
|---------|--|----------|------|
| | Liability Information System | | |

CERCLIS is the repository for site and non-site specific Superfund information in support of the Comprehensive Environmental Response, Compensation and Liability Act (CERCLA). This database contains an extract of sites that have been investigated or are in the process of being investigated for potential environmental risk.

| DNPL | Delisted National Priority List | (3/2004) | ASTM |
|------|---------------------------------|----------|------|

This database includes U.S. Environmental Protection Agency (EPA) Final National Priorty List sites where remedies have proven to be satisfactory or sites where the original analyses were inaccurate, and the site is no longer appropriate for inclusion on the NPL, and final publication in the Federal Register has occurred.

| ERNS | Emergency Response Notification S | Svetem | (12/2002) | ASTM |
|------|-----------------------------------|--------|-----------|------|
| | Emergency Response Notmoution C | Jystom | (12/2002) | |

This EPA database contains data on reported releases of oil and hazardous substances. The data comes from spill reports made to the EPA, U.S. Coast Guard, the National Response Center and/or the Department of Transportation.

| ſ | FINDS | Facility Index System | (2/2003) | ASTM Suplemental |
|-----|-------|-----------------------|----------|------------------|
| . L | | | | |

FINDS data is a comprehensive listing of facilities regulated under a variety of EPA programs. The FINDS database provides some basic information about each facility and a listing of ID numbers in other EPA databases.

| HMIRS | Hazardous Materials Incident Reporting System | (2/2004) | ASTM Suplemental |
|-------|---|----------|------------------|
| | | | |

The HMIRS database contains unintentional hazardous materials release information reported to the US Department of Transportation.

| NFRAP | No Further Remedial Action Planned | (3/2004) | ASTM |
|-------|------------------------------------|----------|------|
| | | | |

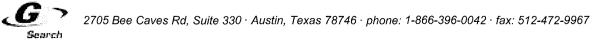
This database includes sites, which have been determined by the EPA, following preliminary assessment, to no longer pose a significant risk or require further activity under CERCLA. After initial investigation, no contamination was found, contamination was quickly removed or contamination was not serious enough to require Federal Superfund action or NPL consideration.

| NPDES | National Pollutant Discharge Elimination System | (2/2003) ASTM Suplemental |
|-------|---|---------------------------|
| | | |

Information in this database is extracted from the (PCS) Water Permit Compliance System database which is used by EPA to track surface water permits issued under the Clean Water Act.

| NPL National Priority List | (3/2004) | ASTM |
|----------------------------|----------|------|
| | | |

This database includes U.S. Environmental Protection Agency (EPA) National Priority List sites that fall under the EPA's Superfund program, established to fund the cleanup of the most serious uncontrolled or abandoned hazardous waste sites identified for possible long-term remedial action.



ENVIRONMENTAL RECORDS DEFINITIONS - FEDERAL

RCRIS Resource Conservation & Recovery Act Information System (4/2004) ASTM

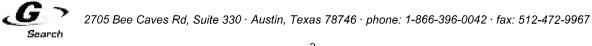
This databases include Handlers, Generators (Large, Small, and Exempt), Transporters, Violations, Corrective Actions, and Treatment, Storage & Disposal Facilities (TSD) (this database includes selective information on sites which handle, generate, transport, store, treat, or dispose of hazardous wastes). See RCRIS Description page for more information.

| RODS | Record Of Decision System | (4/2004) | ASTM Suplemental |
|------|---------------------------|----------|------------------|
| | | (| |

These decision documents maintained by the U.S. EPA describe the chosen remedy for NPL (Superfund) site remediation. They also include site history, site description, site characteristics, community participation, enforcement activities, past and present activities, contaminated media, the contaminants present, and scope and role of response action.

| TRI | Toxics Release Inventory | (12/2002) | ASTM Suplemental |
|-----|--------------------------|-----------|------------------|

This EPA database includes information about releases and transfers of toxic chemicals from manufacturing facilities.



ENVIRONMENTAL RECORDS DEFINITIONS - STATE

| LUST | Leaking Underground Storage Tanks | (9/2000) | ASTM |
|------|-----------------------------------|----------|------|
| | | | |

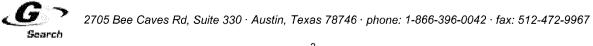
The LUST listing of leaking underground storage tanks is maintained by the Oklahoma Corporation Commission.

| SWF | Solid Waste Facilities | (4/2004) | ASTM |
|-----|------------------------|----------|------|
| 1 | | | |

The Oklahoma Department of Environmental Quality (DEQ) maintained SWF listing contains permitted solid waste facilities, which include: storage units, transfer facilities, recycling units and treatment units.

| UST | Underground Storage Tanks | (9/2000) | ASTM |
|-----|---|----------------------------|------------------|
| | JST database includes a listing of registered under noma Corporation Commission. | ground storage tanks maint | ained by the |
| VCP | Voluntary Cleanup Program | (3/2004) | ASTM Suplemental |

| This Oklahoma DEQ listing contains facilities that are part of the VCP program which provides a |
|--|
| means for private parties and government entities to voluntarily investigate and if warranted, clean |
| up properties that may be contaminated with hazardous wastes. |



RCRIS – Descriptions

<u>Acronyms</u>

RCRISG – RCRIS GENERATOR/HANDLER RCRIST – RCRIS TSD RCRISC – RCRIS CORRECTIVE ACTION

Generator Types

Large Quantity Generators:

- Generate 1,000 kg or more of hazardous waste during any calendar month; or
- Generate more than 1 kg of acutely hazardous waste during any calendar month; or
- Generate more than 100 kg of any residue or contaminated soil, waste or other debris resulting from the cleanup of a spill, into or on any land or water, or acutely hazardous waste during any calendar month; or
- Generate 1 kg or less of acutely hazardous waste during any calendar month, and accumulate more than 1kg of of acutely hazardous waste at any time; or
- Generate 100 kg or less of any residue or contaminated soil, waste or other debris resulting from the cleanup of a spill, into or on any land or water, of acutely hazardous waste during any calendar month, and accumulated more than 100 kg or that material at any time.

Small Quantity Generators:

- Generate more than 100 and less than 1000 kilograms of hazardous waste during any calendar month and accumulate less than 6000 kg of hazardous waste at any time; or
- Generate 100 kg or less of hazardous waste during any calendar month, and accumulate more than 1000 kg of hazardous waste at any time.

Conditionally Exempt Small Quantity Generators:

- Generate 100 kilograms or less of hazardous waste per calendar month, and accumulate 1000 kg or less of hazardous waste at any time; or
- Generate one kilogram or less of acutely hazardous waste per calendar month, and accumulate at any time:
 - 1 kg or less of acutely hazardous waste; or
 - 100 kg or less of any residue or contaminated soil, waste or other debris resulting from the cleanup of a spill, into or on any land or water, or acutely hazardous waste; or
- Generate 100 kg or less of any residue or contaminated soil, waste or other debris resulting from the cleanup of a spill, into or on any land or water, or acutely hazardous waste during any calendar month, and accumulate at any time:
 - 1 kg or less of acutely hazardous waste; or
 - 100 kg or less of any residue or contaminated soil, waste or other debris resulting from the cleanup of a spill, into or on any land or water, of acutely hazardous waste.

TSD Indicator: Indicates that the handler is engaged in the treatment, storage or disposal of hazardous waste. Allowed Values: TSD

Not a TSD, Verified Not a TSD, Unverified

Transporter Indicator: Indicates that the handler is engaged in the transportation of hazardous waste.

Allowed Values: Handler transports wastes for hire (i.e., commercial transport) Handler transports wastes for self Handler transports wastes, but commercial status is unknown Not a transporter, verified Unverified

