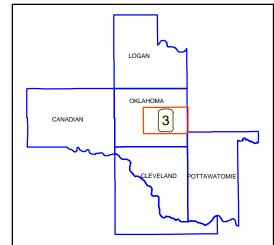





Urban Area Boundary* Functional Classification

Canadian, Cleveland, Logan, McClain, & Oklahoma **Counties**

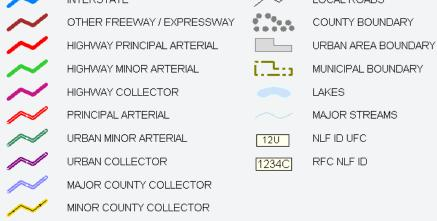
SHEET 3 OF 6





*Based on Adjusted 2000 Census Boundary

OKLAHOMA DEPARTMENT OF TRANSPORTATION PLANNING & RESEARCH DIVISION GIS MANAGEMENT BRANCH 200 N.E. 21ST. STREET OKLAHOMA CITY, OKLAHOMA 73105





NLF ID UFC RFC NLF ID

